# AMENDMENTS TO RESOURCE MANAGEMENT ACT DOCUMENTS

Ōtākaro Avon River Corridor Regeneration Plan: Appendix One

# Contents

U	nderstanding the changes	4
Cŀ	nristchurch District Plan	5
	Chapter 2 Abbreviations and Definitions	5
	Chapter 5 Natural Hazards	
	Chapter 6 General Rules and Procedures	
	Chapter 7 Transport	
	Chapter 8 Subdivision, Development and Earthworks	
	Chapter 9 Natural and Cultural Heritage	
	Chapter 11 Utilities and Energy	
	Chapter 13 Specific Purpose Zones	
	Planning Maps	
Cá	anterbury Land and Water Regional Plan	
	Section 9 Christchurch-West Melton	

# Understanding the changes

The changes to the Resource Management Act 1991 documents are varied. In some instances, it has been necessary to replace entire provisions, whereas in other cases changes have been made to individual words or parts of existing provisions. In each instance the deletions are shown in strike-through and bold, while new provisions are underlined and in bold. Text before a changed provision and text after a changed provision is indicated by the use of '(...)'. Section 13.14 Specific Purpose (Ōtākaro Avon River Corridor) Zone is an entirely new section and is shown in bold and underline. Instructions to aid understanding of what is to be amended are included in a text box.

Further clarity and understanding of the changes can be gained by reviewing the 'Enabling the Activities' section of the Ōtākaro Avon River Corridor Regeneration Plan and the Supplementary Information Document. These documents combined provide an overview of the changes made, together with the rationale for such changes.

Every effort has been made to ensure that the changes specified in the Ōtākaro Avon River Corridor Regeneration Plan give the reader a full and fair understanding of the exact change being made. However, given the complexity of the changes (particularly in respect to the Christchurch District Plan), readers are encouraged to view these amendments alongside the relevant Resource Management Act 1991 instrument they apply to. The original documents are available on the websites of Christchurch City Council and the Canterbury Regional Council.

It is recommended that the new Section 13.14 (beginning on page 31) is read first, as this will aid understanding regarding how the other changes will support the achievement of the Specific Purpose (Ōtākaro Avon River Corridor) Zone's objectives and policies.

# Christchurch District Plan

# **Chapter 2 Abbreviations and Definitions**

Amend definition of 'Site' as follows:

### Site

means an area of land or volume of space shown on a plan with defined <u>boundaries</u>, whether legally or otherwise defined <u>boundaries</u>. It includes:

(...)

Site includes the access to the site.

For the purposes of the Specific Purpose (Ōtākaro Avon River Corridor) Zone, a site is as per the above, except that in respect of otherwise defined boundaries it shall be the area that is used for all the buildings and activities in a particular proposal.

# **Chapter 5 Natural Hazards**

Amend Policy 5.2.2.2.1 as follows:

### 5.2.2.1 Policy - Flooding

(...)

- b. In the High Flood Hazard Management Area:
  - i. provide for development of a residential unit on residentially zoned land where the flooding risk is predominantly influenced by sea-level rise and where appropriate mitigation can be provided that protects people's safety, well-being and property from unacceptable risk; and
  - ii. within the Specific Purpose (Ōtākaro Avon River Corridor) Zone, provide for structures in accordance with Policy 13.14.2.1.8.
  - iii. in all other cases, avoid <u>subdivision</u>, use or development where it will increase the potential risk to people's safety, well-being and property.

Amend Table 5.4.1.1b (under Rule 5.4.1.1 Permitted activities) as follows:

Table 5.4.1.1b

Activ	ity	Activity specific standards
P13	Filling or excavation in zones other than commercial, industrial, and rural zones that is not provided for under Rule 5.4.1.1 P10-P12 or P17_P18.	a. A maximum height of 0.3m of filling above ground level and 0.6m depth of excavation below ground level; and  ()
P18	Filling or excavation in the Specific Purpose (Ōtākaro Avon River Corridor) Zone that is not provided for under Rule 5.4.1.1 P10-P12.	level and 0.6m depth of excavation below ground level;

Amend Table 5.4.1.5a (under Rule 5.4.1.5 Restricted discretionary activities) as follows:

# Table 5.4.1.5a

Activi	ty	The Council's discretion shall be limited to the following matters:
RD2	Filling or excavation which is	()
	not a permitted activity	
	under P10, P11, P12, or P17	
	set out in Rule 5.4.1.1, or	
	filling or excavation that	
	exceeds the standards in P13	
	- P15 <u>or P18</u> set out in Rule	
	5.4.1.1.	

Add a new permitted activity (P10) to Rule 5.4.6.1 Permitted activities as follows:

Activi	ty	Activity specific standards
P10	Public amenities within the	<u>Nil</u>
	Specific Purpose (Ōtākaro	
	Avon River Corridor) Zone,	
	excluding visitor information	
	centres, public toilets and	
	changing rooms.	

Add a new restricted discretionary activity (RD3) to Table 5.4.6.2 Restricted discretionary activities as follows:

Activ	ity	The <u>Cou</u>	ncil's discretion shall be limited to the
RD3	Any new building within the Specific Purpose (Ōtākaro Avon River Corridor) Zone, other than as provided for in 5.4.6.1 P1, P3, P4 and P10.	following  a. Whe	g matters: ether, based on an evaluation prepared by ably qualified and experienced fessionals: The filling undertaken is adequate such that the building site no longer falls
		<u>ii.</u> <u>iii.</u>	within the criteria contained in the definition of High Flood Hazard Management Area; The proposal will avoid contributing to potential cumulative transfer of natural hazard risk to other people and property; and functional access and egress will be maintained within and beyond the site

Activity	The Council's discretion shall be limited to the			
	following matters:			
		during a hazard event; or		
	<u>b.</u>	Wh	ether, based on an evaluation prepared by	
		<u>suit</u>	tably qualified and experienced	
		pro	fessionals:	
		<u>i.</u>	the structure proposed will maintain	
			its sanitation, safety and functionality	
			during an inundation hazard event or	
			when there is a temporary loss of	
			functionality it can be reinstated within a	
			time appropriate to its use;	
		<u>ii.</u>	the proposal will avoid contributing to	
			potential cumulative transfer of natural	
			hazard risk to other people and property;	
		iii.	functional access and egress will be	
			maintained within and beyond the site	
			during a hazard event;	
		iv.	back-up servicing that does not rely on the	
			Council's reticulated network is provided	
			and is able to be used in the event the	
			primary servicing fails;	
		v.	the proposal will not result in an	
			unacceptable risk to life or property,	
			recognising that, over time, predictions	
			around sea level rise will result in changes	
		to risk and considering the ability for the		
		relocation or removal of structures and any consent monitoring proposed; vi. the proposal will not exacerbate the		
			effects of the natural hazard or generate	
			the need for new mitigation works to	
			protect the proposed structures; and	
	<u>\</u>	<u>/ii.</u>	an adequate management plan is	
			provided that includes where appropriate:	
			A. <u>information on the hazards advice</u>	
			system being used to monitor	
			anticipated hazards;	
			B. evidence of alternative	
			accommodation options available;	
			<u>and</u>	
			<u>C.</u> <u>instructions on using the proposed</u>	
			back-up servicing.	

Amend Rule 5.4.6.3 NC1, NC2 and NC4 as follows:

### 5.4.6.3 Non-complying activities

a. The activities listed below are non-complying activities where the activity is located within the area shown on the planning maps as <u>High Flood Hazard Management Area</u>.

# Activity Any subdivision which creates an additional vacant allotment or allotments from a site within a NC1 High Flood Hazard Management Area shown on the planning maps except where: a. the additional allotment or allotments is entirely within the Specific Purpose (Ōtākaro Avon River Corridor) Zone and is not intended for a habitable building or is intended for a building that has a resource consent under Rule 5.4.6.2 RD3; or a. b. the additional allotment or allotments is entirely outside the High Flood Hazard Management Area; or **b.** c. if the additional allotment or allotments is partially within the High Flood Hazard Management Area, the additional allotment or allotments contains a net site area capable of containing a complying residential unit entirely outside of the High Flood Hazard Management Area. NC2 New buildings within a High Flood Hazard Management Area shown on the planning maps, unless specified in P1 – P7 or P9, <u>or P10</u> in Rule 5.4.6.1, or RD2<u>- RD3</u> in Rule 5.4.6.2. NC3 The replacement or repair of buildings that do not meet one or more of the activity specific standards in Rule 5.4.6.1, unless specified in RD2 in Rule 5.4.6.2. NC4 Change in use of a site that increases the occupancy of the site, unless specified in P1 or P2 in Rule 5.4.6.1, or RD2, or RD3 in Rule 5.4.6.2.

# **Chapter 6 General Rules and Procedures**

# 6.1 Noise

Amend Table 1: Zone noise limits outside the Central City (under Rule 6.1.5.2.1 Zone noise limits outside the Central City) as follows:

Table 1: Zone noise limits outside the Central City

Zone of site receiving noise from		Time (hrs)	Noise Limit (dB)	
the a	activity		L <sub>AEg</sub>	L <sub>Amax</sub>
a.	All residential zones (other	07:00-22:00	50	n/a
	than in the Accommodation			
	and Community Facilities			
	Overlay)			
b.	All rural zones, except Rural			
	Quarry Zone, assessed at any			
	point within a notional			
	boundary			
c.	Specific Purpose (Flat Land	22:00-07:00	40	65
	Recovery) and Specific			
	Purpose (Ōtākaro Avon River			
	<u>Corridor)</u> Zone <u>s</u>			
d.	Papakāinga/Kāinga Nohoanga			
	Zone			
()				

Amend Table 4: Location-specific noise standards (under Rule 6.1.6.2.3 Temporary Activities) as follows:

**Table 4: Location-specific noise standards** 

	Location	Maximum No.	Time limit (Hrs)	Noise	limit (dB)	Qualifications
				L <sub>Aeq</sub>	L <sub>AFmax</sub>	
()						
i.	Victoria Square	20 days per year	09:00-22:30	70	85	
<u>i.</u>	Specific Purpose (Ōtākaro Avon River Corridor) Zone	30 days per year	09:00-22:30	70	<u>85</u>	a. Assessed at the boundary of any site: i. In a residential zone adjoining the Specific Purpose (Ōtākaro Avon River Corridor) Zone; or ii. Identified in Appendix 13.14.6.2 that is in private ownership; or iii. Located within an Edge Housing Area Overlay or Trial Housing Area Overlay as shown in the Development Plan in Appendix 13.14.6.1

# **6.2** Temporary activities, Buildings and Events

Amend Rule 6.2.4.1.1 P2 (Temporary activities, buildings and events) as follows:

# 6.2.4.1.1 Permitted activities

Activity			Activity specific standards					
Ever	nts							
P2	Comm	unity gatherings,	i.	Events s	hall not be open t	to participants for more	e than:	
	celebra	ations, non-		four con	secutive weeks ir	any one year; or		
	motori	sed sporting events	ii.	six week	ends in any one y	ear (including public h	olidays where	
	and pe	rformances		these fal	I adjacent to wee	ekends); or		
	includi	ng:	iii.	twelve n	on-consecutive d	ays in any one year.		
			<u>iv.</u>	Except t	hat the number o	of days is not restricted	d in the Specific	
	a.	carnivals and fairs;		<u>Purpose</u>	(Ōtākaro Avon R	River Corridor) Zone un	ntil 01 July 2024,	
	b.	festivals;		where t	hese events are:			
	C.	holiday						
		observances;		<u>A.</u>		an 100m from an adjo		
	d.	races;				, Edge Housing Area O	_	
	e.	parades;		Housing Area Overlay, or from a site listed in				
	f.	concerts; and		Appendix 13.14.6.2 which is in private ownership and				
	g.	exhibitions.		has a Residential alternative Zone; and				
				B. undertaken by or on behalf of the Council, the Canterbury Regional Council or the Crown.				
					Canterbury Reg	ional Council or the Cr	own.	
			l	b. Events s	hall meet the acti	vity standards for tem	porary activities	
						5.2.3 with the exceptio		
					on with an event			
			i.	Any day		From 09:00 to 22:00		
			ii.		th an Event	From 09:00 to		
				wing fireworks	midnight			
		iii.			From 09:00 to 01:00			
				Guy Fawke		From 09:00 to 23:00		
			iv.  Guy Fawkes Night  From 09:00 to 23:00				1	
			(	c. From 22	:00 to 07:00, eve	nts shall meet the rules	for outdoor	
				lighting i	n Rule 6.3.6, but	are otherwise exempt	from Rule 6.3.6.	

# Amend Rule 6.2.4.1.1 P7 (Temporary activities, buildings and events) as follows:

Tem	porary <u>public artworks</u> and	porary public artworks and community activities						
Р7	Public and not-for-	Nil						
	profit community							
	activities, education							
	activities and ancillary							
	retailing (except as							
	provided for in Rule							
	6.2.4.1.1 P2 or P10) in:							
	a. any commercial zone;							
	b. any open space zone;							
	c. the Industrial General							
	Zone;							
	d. the Specific Purpose							
	(Schools) Zone;							
	e. the Specific Purpose							
	(Tertiary Education)							
	Zone;							
	f. the Specific Purpose							
	(Ōtākaro Avon River							
	Corridor) Zone; and							
	<b>f</b> g. the Transport Zone.							

# Amend Rule 6.2.4.1.1 P10 (Temporary activities, buildings and events) as follows:

Tem	Temporary commercial activity						
P10	Temporary markets (except	a. Temporary markets shall not operate from a single site for more					
	as provided for by Rule	t	han the following numbe	r of	days per year:		
	6.2.4.1.1 P2).						
		()					
		vii.	Specific Purpose	<u>a.</u>	12 days; or		
			(Ōtākaro Avon River	<u>b.</u>	<b>Unlimited where these</b>		
			Corridor) Zone		events are located more		
					than 100m from an		
					adjoining residential zone,		
					<b>Edge Housing Area Overlay</b>		
					or Trial Housing Area		
					Overlay as shown on the		
					Development Plan in		
					Appendix 13.14.6.1, or		
					from a site listed in		
					Appendix 13.14.6.2 which		
					is in private ownership and		
					has a Residential		
					alternative Zone.		
				Adv	vice note:		
				<u>1.</u>	Markets in public open		
					spaces and reserves may		
					require an Events Permit.		

# Amend Rule 6.2.4.1.1 P12 (Temporary activities, buildings and events) as follows:

P12	Food trucks not ancillary to	()	
	another temporary activity	b.	In all zones other than the Central City Business and Avon River
	and building, after 30 April		Precinct/Te Papa Ōtākaro and Specific Purpose (Ōtākaro Avon
	2018.		River Corridor) Zones, food trucks shall be limited to
			30m² <u>GFA</u> per <u>site</u> .
		()	

Amend Table 6.3.6.1: Light Spill Standards by Zone (under Rule 6.3.6) as follows:

Table 6.3.6.1: Light Spill Standards by Zone

Zone	e or scheduled activity	Permitted lux spill (horizontal and vertical)
	()	
XV.	Specific Purpose	4.0
	(Cemetery) Zone; Specific	
	Purpose (Hospital) Zone	
	other than Christchurch	
	Hospital; Specific Purpose	
	(School) Zone; Specific	
	Purpose (Tertiary	
	Education) Zone; Specific	
	Purpose (Flat Land	
	Recovery) Zone <u>; <b>Specific</b></u>	
	Purpose (Ōtākaro Avon	
	River Corridor) Zone	
	()	

# **6.6 Water Body Setbacks**

Amend Rule 6.6.3 h. as follows:

h. The following activities are exempt from Rules 6.6.4 - 6.6.6, except where specified in Rule 6.6.3(i). below:

(...)

- xv. Within the Specific Purpose (Ōtākaro Avon River Corridor) Zone, any permitted buildings that are located within a Landing Overlay as shown on the Development Plan in Appendix 13.14.6.1 where;
  - (a) consent has been obtained and exercised to undertake earthworks or indigenous vegetation clearance within a Landing Overlay under Rule 13.14.4.1.2 C3 or Rule 13.14.4.1.3 RD7, and
  - (b) the building is located on a Landing developed in accordance with such a consent.

- i. The exemptions in h. above do not apply in the following circumstances:
  - within a Ngā Wai <u>site of Ngāi Tahu Cultural Significance</u> identified in Schedule 9.5.6.4, <u>outside of the Specific Purpose (Ōtākaro Avon River Corridor) Zone</u>, the exemptions listed in h. iii-v do not apply.

(...)

# 6.8 Signs

# Amend Rule 6.8.4.1.1 Permitted Activities P7 as follows

	Activity	
P7	Business and building identification signs made of three dimensional letters and/or symbols in:  a. residential zones (other than the Residential Guest Accommodation Zone or where located within a Character Area Overlay); b. the Papakāinga / Kāinga Nohoanga Zone; c. all open space and rural zones; and d. the Specific Purpose (School) Zone; and e. the Specific Purpose (Ōtākaro Avon River Corridor) Zone.	E Signs shall not extend above facade height

# Amend Rule 6.8.4.1.3 Restricted discretionary activities RD1 as follows:

Activity		Council's discretion shall be limited to the
		following matters:
RD1 a.	Any sign listed in Rule 6.8.4.1.1 P1 - P15 (other than P7, P8, P9 or P15), that does not meet one or more of the activity specific standards, other than signs provided for in Rule 6.8.4.1.2C1, Rule 6.8.4.1.3 RD2 - RD4, or discretionary or non-complying activities in Rule 6.8.4.1.4 and Rule 6.8.4.1.5.  In the Specific Purpose (Ōtākaro Avon River Corridor) Zone, any sign listed in Rule 6.8.4.1.1 P7 that does not meet one or more of the activity specific	s - Rule 6.8.5.1

Activity		Council's discretion shall be limited to the
		following matters:
	standards other than signs provided for	
	in Rule 6.8.4.1.2 C1 and Rule 6.8.4.1.4	
	D1.	
	<b>b.c.</b> Any application arising from this rule	
	shall not be publicly notified and shall	
	be limited notified only to the New	
	Zealand Transport Agency where it	
	concerns a <u>road</u> under its control	
	(absent its written approval).	

Amend Rule 6.8.4.1.5 Non-Complying Activities as follows:

# 6.8.4.1.5 Non-complying activities

a. The activities listed below are non-complying activities.

	Activity
NC1	Any billboard within the Industrial Park Zone (Memorial Avenue) or the Specific Purpose
	(Ōtākaro Avon River Corridor) Zone.

# Amend Rule 6.8.4.2.4 Signs attached to buildings as follows:

Zone or scheduled activity	Maximum total area of signs per	Maximum height above ground level
	building	at top of <u>sign</u>
()	2m²	4 metres or façade <u>height</u> , whichever
		is lower
Rural Banks Peninsula Zone		
Specific Purpose (Ōtākaro Avon		
River Corridor) Zone		
()		

# Amend Rule 6.8.4.2.6 Free-standing signs as follows:

Zone or scheduled	Number of signs	Maximum <u>total</u>	Maximum height above ground level at top of
activity	per <u>site</u>	area of signs	sign
()	1 for each formed	1m² per sign	4 metres
	vehicle access		
All rural zones	(refer to Rule		
	6.8.4.2.6 c. and d.		
	below) and 1 for		
Specific Purpose	each formed		
(Ōtākaro Avon	pedestrian		
River Corridor)	entrance (refer to		
Zone, except within	Rule 6.8.4.2.6 d.		
an Edge Housing	below).		
Area Overlay or			
Trial Housing Area			
Overlay, as shown			
on the			
Development Plan			
in Appendix			
<u>13.14.6.1.</u>			
Specific Purpose	<u>1</u>	0.2m <sup>2</sup>	4 metres
(Ōtākaro Avon			
River Corridor)			
Zone within an			
Edge Housing Area			
Overlay or Trial			
Housing Area			
Overlay, as shown			
on the			
Development Plan			
<u>in Appendix</u>			
<u>13.14.6.1.</u>			
()			

Zone or scheduled	Relating to	o Pedestria	an	Relating to Vehicle Entrances				
		Entrances						
	Number of signs per vehicle or pedestrian	width	total area of a <u>sign</u>		Maximum width	of a <u>sign</u>	Maximum height above ground level at top of sign	
()	entrance  1 for each formed vehicle access		2m²	2 metres	2 metres	9m²	6 metres	
All specific purpose zones, other than Specific Purpose Lyttelton Port), Specific Purpose Airport), Specific Purpose (Ōtākaro	(refer to Rule 6.8.4.2.6 c. and d. below) and 1 for each formed pedestrian entrance (refer to Rule 6.8.4.2.6 d. below),							
Avon River Corridor) and Specific Purpose (Hospital) Zones ()	a. (other than billboards permitted under Rule 6.8.4.1.1							

Amend Rule 6.9.4.1.3 Restricted Discretionary Activities RD1 as follows:

# 6.9.4.1.3 Restricted discretionary activities

Activ	Activity		The	Council's discretion shall be limited to the following
	1		mat	ters:
RD1	Sale	and/or supply of alcohol between	a.	Amenity - Rule 6.9.5.1
	the	hours of 23:00 and 07:00 from any		
	site	located within 75m of a residential		
	zone	e, an Edge Housing Area Overlay or		
	Tria	l Housing Area Overlay within the		
	Spe	cific Purpose (Ōtākaro Avon River		
	Corı	ridor) Zone as shown on the		
	Dev	elopment Plan in Appendix		
	13.1	14.6.1 or a site identified in		
	App	endix 13.14.6.2 that is in private		
	owr	nership and has a Residential		
	alte	rnative Zone, other than the sale		
	and	or supply of alcohol:		
	a.	to any person residing on the		
	١.	premises;		
		for consumption off the premises;		
		authorised by a special licence;		
	d.	accompanying a meal served by a		
		guest accommodation premises;		
		and		
	e.	in a Category 2 Entertainment and		
		Hospitality Precinct (as identified		
		on the Central City Entertainment		
		and Hospitality Precinct Overlay		
		planning map) where the restricted		
		hours are 23:00 to 07:00 along		
		Victoria Street and 01:00 to 07:00		
		for other Category 2 precincts.		

# **Chapter 7 Transport**

Amend Figures 20a, 20c and 20e (contained within Appendix 7.5.12 Road classification system) to reflect the spatial replacement of the affected part of the Specific Purpose (Flat Land Recovery) Zone with the Specific (Ōtākaro Avon River Corridor) Zone as follows:

Figure 20a - Map of Road Classification

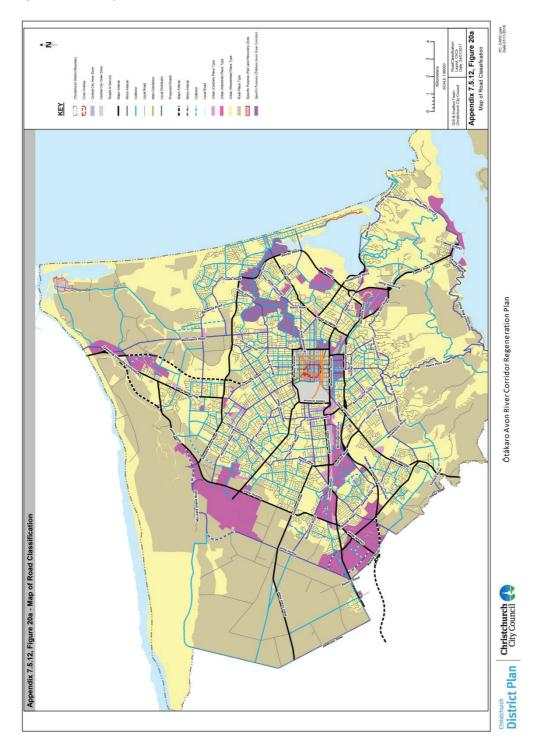


Figure 20c – Road Classification Map Enlargement

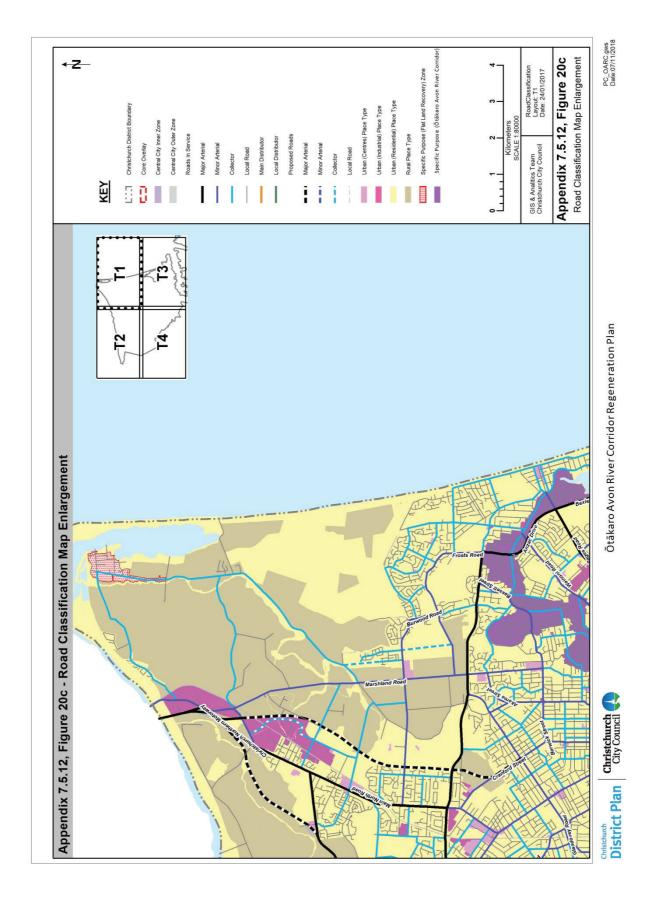
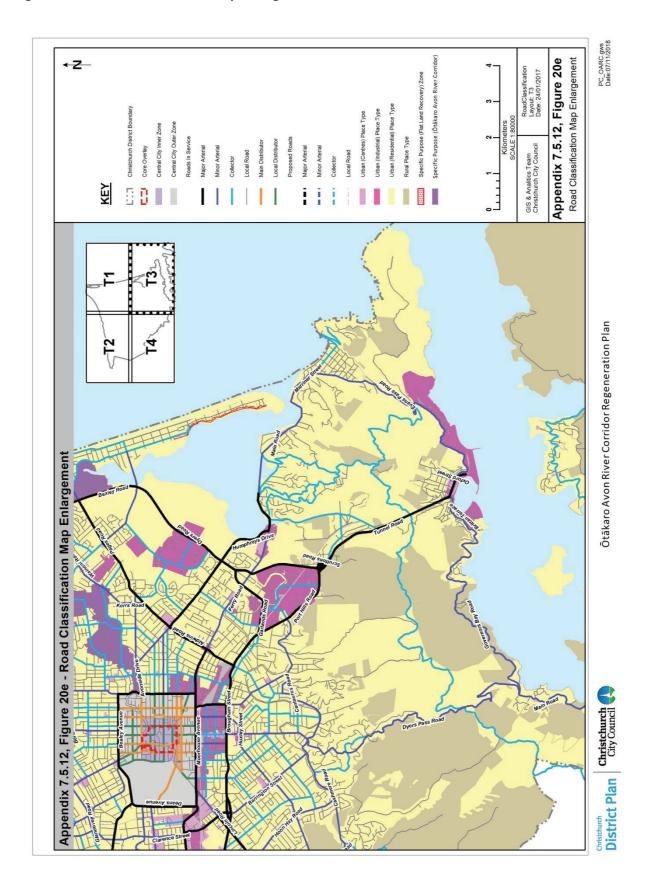


Figure 20e - Road Classification Map Enlargement



# Chapter 8 Subdivision, Development and Earthworks

Amend Rule 8.6.1 Minimum net site area and dimension, as follows:

### 8.6.1 Minimum net site area and dimension

(...)

b. <u>Allotments</u> in the Residential Suburban Density Transition and Open Space Metropolitan Facilities (Addington Racecourse and Rugby Park) Zones <u>and within an Edge Housing Area</u>

<u>Overlay identified in Appendix 13.14.6.1 within the Specific Purpose (Ōtākaro Avon River Corridor) Zone</u> shall have a minimum dimension of 13m x 16m.

(...)

g. Allotments on a site listed in Appendix 13.14.6.2, and which are in private ownership, shall have the minimum dimension applying to the zoning specified as the Alternative Zone in Appendix 13.14.6.2.

Amend Table 4 (under Rule 8.6.1 Minimum net site area and dimension), as follows:

Table 4. Minimum net site area – specific purpose zones

	Zone	Mi	nimum <u>net site area</u>
a.	()		
<u>f.</u>	Specific Purpose (Ōtākaro Avon River Corridor) Zone		Within the Edge Housing Area Overlay identified in Appendix 13.14.6.1 – 330m²; On a site listed in Appendix 13.14.6.2, and which is in private ownership, the minimum net site area shall be that which applies in Rule 8.6.1 Table 1 to the zoning specified as the Alternative Zone in Appendix 13.14.6.2; or No minimum net site area in all other cases.

Amend Appendix 8.10.3 (New road standards), as follows:

# Appendix 8.10.3 New road standards

Road classification	Road widths (m)		Roadway widths (m)		Minimum lanes	Minimum Number of Footpaths	Median	Amenity strip	Cycle facilities
	Min	Max	Min	Max					
()									
Local road – Residential	16##	20	**	12	2	2##	No	Yes	*
Local roads which serve an Edge Housing Area Overlay in the Specific Purpose (Ōtākaro Avon River Corridor) Zone		20	6***#		1	1	<u>No</u>	No	-
Local road - Rural	16	20	7	14	2	No	No	No	*

Clarifica	Clarification of standards			
1	"Yes" means that the provision of those facilities shall be incorporated into the design and construction of the <u>road</u> .			
2	* means that the provision of those facilities is allowed for in the standards for <u>road</u> design and construction and/or shall be considered as conditions of consent on <u>subdivision</u> .			
3	** means that a local residential <u>road</u> with a <u>roadway</u> width 7m or wider, but not greater than 9m is a controlled activity. A local residential <u>road</u> with a <u>roadway</u> width greater than 9m, but not greater than 12m is a restricted discretionary activity. A local residential <u>road</u> with a <u>roadway</u> width less than 7m or greater than 12m is a full discretionary activity.			
4	*** means that a local residential road with a roadway width between 6m and 9m is a controlled activity. A local residential road with a roadway width less than 6m or greater than 9m is a restricted discretionary activity.			
-4 <u>5</u>	Amenity strips shall only be required on <u>rural roads</u> where these adjoin a residential zone.			

<u> 5 6</u>	Local hillside <u>roads</u> (on any part of a zone on the slopes of the Port Hills and <u>Banks Peninsula</u> ) may only require one footpath.				
<del>6</del> <u>7</u>	Some localised <u>road</u> widening may be required at <u>intersections</u> to increase capacity.				
<del>7</del> <u>8</u>	The minimum diameter for a cul-de-sac turning head is:				
	Residential 25 metres				
	Business	30 metres			
<u>8 9</u>	# means excludes any parking				
<del>9</del> - <u>10</u>	For more information on the Road Classification, refer to Appendix 7.5.12 of Chapter 7				
<del>10</del> <u>11</u>	## A 14m <u>road</u> width and one footpath is optional where a <u>road</u> only provides <u>access</u> to less than 20 <u>residential units</u> and is less than 100m in length.				

# Chapter 9 Natural and Cultural Heritage

# 9.1 Indigenous Biodiversity and Ecosystems

Add new restricted discretionary activity to Rule 9.1.4.1.3 as follows:

RD6 a. Indigenous vegetation clearance

within a Site of Ecological
Significance listed in Schedule A of

Appendix 9.1.6.1 that:

i. is not provided for by Rule 9.1.4.1.1 P1 or P3; and

ii. is located within a Landing

Overlay as shown on the

<u>Ōtākaro Avon River Corridor</u>

Development Plan in

Appendix 13.14.6.1.

### Advice note:

1. Reference should also be made to the rules in Chapter 13.14 pertaining to indigenous vegetation clearance.

a. Indigenous biodiversity and ecosystems - Rule9.1.5.2.

# Amend Rule 9.1.4.1.5 as follows:

- NC1 Indigenous vegetation clearance, that is not provided for by Rule 9.1.4.1.1 P1 or P3, or Rule 9.1.4.1.3 RD3 RD<u>56</u>:
  - a. within a Site of Ecological Significance listed in Schedule A of Appendix 9.1.6.1 or
  - b. of vegetation listed in Appendix 9.1.6.6.

(...)

# 9.2 Landscapes and Natural Character

Amend Table 2 in Rule 9.2.5 (under Landscape overlays – significant features and rural amenity landscapes) as follows:

Table 2: Rules - Landscape overlays - significant features and rural amenity landscapes

Activities	SF
	2.0 Ōtūkaikino Creek
	3.0 Styx River/ Pūharakekenui
	7.0 Waikākāriki/ Horseshoe Lake
	8.1 and 8.3 Ōtākaro/ Avon River
	10.0 Heathcote River/ Ōpāwaho
()	
p. A building with a footprint of 100m² or less for an activity	P24
which is listed as a permitted activity in Rule 13.14.4.1.1 and is	
located within a Landing Overlay as shown on the Ōtākaro	
Avon River Corridor Development Plan in Appendix 13.14.6.1.	
Limited to one building per Landing Overlay.	

# 9.4 Significant and Other Trees

# Amend Rule 9.4.4.1.1 Permitted activities P6 as follows:

- P6 a. Felling of any tree, including ancillary earthworks, in:
  - i. parks, <u>public open</u>

    <u>space</u> or <u>road</u>

    corridors in

    <u>Christchurch City;</u> or
  - ii. Parks, <u>public open</u>
    <u>spaces</u> or <u>road</u>
    corridors in Akaroa as
    shown in Appendix
    9.4.7.4.
  - b. This rule does not apply to the felling of trees within Central City road corridors or the state highway road corridors, as this is provided for in Rule 9.4.4.1.1 P7.

Advice note:

 For the purposes of this rule, <u>Christchurch City</u> means the area shown at Appendix 2.2 of Chapter 2 Definitions.

- (...)
- v. unless:
- (...)
- H. the tree is located within the Specific Purpose (Ōtākaro Avon River Corridor) Zone.

# Chapter 11 Utilities and Energy

Amend 11.6.4 Discretionary activities D1 as follows:

### 11.6.4 Discretionary activities - Energy

a. The activities listed below are discretionary activities, provided they meet the activity standards in Rule 11.9.

### **Activity**

**D1** Any activity listed in Rule 11.6.1 P2 that does not meet activity specific standard (a) where:

- a. The activity occurs in the Rural, Commercial (other than in the <u>Central City</u>), or Industrial or <u>Specific Purpose (Ōtākaro Avon River Corridor)</u> Zones and does not occur within the area covered by the Christchurch International Airport Protection Surfaces; and
- b. Any solar concentrator does not reflect light into a Residential Zone, an Edge Housing Area Overlay or Trial Housing Area Overlay identified in Appendix 13.14.6.1, or a site listed in Appendix 13.14.6.2 which is in private ownership and has a Residential alternative Zone, for more than 15 hours per annum.

(...)

# Chapter 13 Specific Purpose Zones

# 13.6 Specific Purpose (School) Zone

Amend 13.6.6 Appendices as follows:

### Appendix 13.6.6.1 State Schools

	School Name	Location	Map Ref	Alternative Zone
()	()	()	()	
8	Avonside Girls' High School	Avonside Drive, Avonside	32	RS and SP(OARC) in relation to land within the Green Spine or Ōtākaro Loop Reach – as shown in the Ōtākaro Avon River Corridor Development Plan in Appendix 13.14.6.1.
()	()	()	()	

# 13.11 Specific Purpose (Flat Land Recovery) Zone

Amend 13.11.1 Introduction as follows:

### 13.11.1 Introduction

- a. This introduction is to assist the lay reader to understand how this chapter works and what it applies to. It is not an aid to interpretation in a legal sense.
- b. This chapter relates to activities that may occur in the Specific Purpose (Flat Land Recovery) Zone. An objective, policies, rules, standards and assessment criteria provide for activities in this zone.
- c. The Specific Purpose (Flat Land Recovery) Zone largely mirrors the flat land areas that were 'red-zoned' as a result of the Canterbury earthquakes, on the estuary side of South

  Brighton/Southshore and at Brooklands. The long term future use of these areas will be the subject of a separate process. The area includes land on the estuary side of South Brighton/Southshore and either side of the Avon River through to Fitzgerald Avenue.
- d. The Ōtākaro Avon River Corridor portion of the 'red zone' was rezoned from Specific Purpose (Flat Land Recovery) to Specific Purpose (Ōtākaro Avon River Corridor) through a Regeneration Plan. The land within the Specific Purpose (Flat Land Recovery) Zone is to be the subject of a separate process to determine its long term future use. This process was outlined in the 'Residential Red Zone Programme' in the Recovery Strategy for Greater Christchurch, Mahere Haumanutanga o Waitaha, and referred to in the Land Use Recovery Plan, Te Mahere Whakahaumanu Tāone. In the Greater Christchurch Earthquake Recovery: Transition to Regeneration (Transition Recovery Plan) 2015, it is stated that a new Crown-Council entity called 'Regenerate Christchurch' will oversee the long-term

- development and enhancement of Christchurch's residential red zone. Regenerate
  Christchurch has a role in developing plans and strategies for areas within its scope such as
  the residential red zone. The development of these plans and strategies will occur under a
  different timeframe to the Replacement District Plan process.
- e. This chapter seeks to protect the Specific Purpose (Flat Land Recovery) Zone from inappropriate <u>subdivision</u>, land use and development that would compromise or impede options for the long term recovery and future use, or increase the risk to people's safety, property and infrastructure from the effects of natural hazards. As an interim zone, activities are limited to those existing and their limited modification, temporary activities, and immediate recovery activities.
- f. The provisions in this chapter give effect to the Chapter 3 Strategic Directions Objectives.

Insert entire new 13.14 section as follows:

### 13.14 Specific Purpose (Ōtākaro Avon River Corridor) Zone

### 13.14.1 Introduction

- a. This introduction is to assist the lay reader to understand how this chapter works and what it applies to. It is not an aid to interpretation in a legal sense.
- <u>b.</u> This chapter relates to activities that may occur in the Specific Purpose (Ōtākaro Avon River Corridor) Zone. Objectives, policies, rules, standards and assessment criteria provide for activities in this Zone.
- c. This chapter relates to the area of land that falls within the Ōtākaro Avon River Corridor Regeneration Plan. These are predominantly areas of land that run alongside the Ōtākaro Avon River which were 'red zoned' as a result of the Canterbury Earthquakes in 2010 and 2011 and which were previously part of the Specific Purpose (Flat Land Recovery) Zone, with some adjoining public open spaces. The Specific Purpose (Ōtākaro Avon River Corridor) Zone provides for a range of activities and outcomes that have been identified in the Ōtākaro Avon River Corridor Regeneration Plan. The objectives, policies, rules, standards and assessment criteria in this chapter seek to manage activities in the Zone through identifying sub-areas in the Development Plan in Appendix 13.14.6.1 and setting out specific provisions for each of them.
- d. The provisions in this chapter give effect to the Chapter 3 Strategic Directions Objectives.

# 13.14.2 Objectives and Policies

### 13.14.2.1 Objective – Regeneration

- a. The regeneration of the Ōtākaro Avon River Corridor achieves the following priority outcomes:
  - <u>Significant areas of restored natural environment containing a predominance of indigenous planting, wetlands and restored habitat for indigenous fauna, birdlife and indigenous species, improved surface water quality and provision for the practice of mahinga kai;</u>

- <u>ii.</u> <u>Flood hazard and stormwater management infrastructure that mitigates natural hazard risks for the Ōtākaro Avon River Corridor and surrounding areas and is integrated with the natural landscape;</u>
- <u>iii.</u> Accessibility and connectivity across and along the Ōtākaro Avon River Corridor, and with existing communities; and
- iv. A predominance of natural and open spaces, with limited areas of built development concentrated in specific Reaches, residential areas, Activity Area Overlays and Landing Overlays.
- b. The Ōtākaro Avon River Corridor supports opportunities for other uses and activities that are compatible with the priority outcomes in a. above, including:
  - i. <u>Increased opportunities for recreation, cultural activities and community-based</u> activities;
  - ii. A range of visitor attractions and limited small-scale retail activities;
  - <u>iii.</u> Limited residential development on the outer edge of the Zone to improve integration between the edge of existing neighbourhoods and the activities within the Ōtākaro Avon River Corridor;
  - iv. Varied learning, experimenting and research opportunities, including testing and demonstrating adaptation to natural hazards and climate change; and
  - v. <u>Transitional activities and structures where these do not compromise the priority outcomes in a. above.</u>
- c. The continuation of pre-earthquake activities on privately-owned properties that still exist within the Ōtākaro Avon River Corridor.

# 13.14.2.1.1 Policy - Ōtākaro Avon River Corridor Areas

- a. Recognise that areas within the Ōtākaro Avon River Corridor have different priorities, characteristics and expected levels of built form, by spatially defining different areas within the Ōtākaro Avon River Corridor and managing these areas to:
  - <u>i.</u> Provide for the activities identified as 'Intended Activities' in Table 1 below, and ensure other activities are compatible with the 'Character Outcomes' and 'Intended Activities' in Table 1 below.
  - ii. Avoid other activities that are not compatible with the 'Character Outcomes' or 'Intended Activities' in Table 1 below.
- b. Provide for limited retail activities which support the 'Intended Activities' within the Zone, while ensuring that they do not undermine the continued viability of nearby commercial centres.

Table 1 – Corridor Areas and Overlays

Area/Overlay	Character Outcomes	Inf	tended Activities
		+ =	
Green Spine	The Green Spine is to be	<u>d.</u>	stormwater management and
	predominantly natural open space		flood protection infrastructure,
	providing for stormwater	le le	including stopbanks
	management, flood protection and	<u>D.</u>	ecological restoration and
	significant ecological restoration,		enhancement
	with enhanced indigenous habitat	<u>c.</u>	outdoor recreation activities
	and mahinga kai opportunities.		and entertainment activities
	Stormwater management and		compatible with a. and b. above
	flood protection activities are to be	d.	outdoor community-based
	integrated into a naturalised and	<u></u>	activities, including community
	ecologically restored environment.		gardens, markets, social events
	Good Garage Control Co		and other gatherings
	The Green Spine will be largely free		compatible with a. and b.
	of built development, providing a		above
	continuous area of public open	e.	transport connections
	space with trails, paths and	<u> </u>	
	footbridges, extending from the		
	central city to the sea.		
	Built development and other		
	activities will be largely limited to		
	and concentrated in the Landing		
	Overlays, Edge Housing Area		
	Overlays, an Activity Area Overlay		
	and Trial Housing Area Overlays		
	(refer below).		
	Retail activities will be limited to		
	Landing Overlays and an Activity		
	Area Overlay (refer below).		
Eastern Reaches	These Reaches are to be	<u>a.</u>	ecological restoration and
	predominantly open and natural		enhancement
	environments with restored	b.	urban farms
	ecological areas and activities that	<u>c.</u>	eco-sanctuaries
	relate to, and are compatible with,	<u>d.</u>	visitor attractions relating to,
	those restored natural values and		and compatible with, the
	environment. Productive use of		natural values
	the land is also anticipated.	<u>e.</u>	recreation activities
			compatible with the natural
	A low density and small scale of		environment and restored
	built form is generally anticipated		ecology
	within the Eastern Reaches. Large-	<u>f.</u>	activities supporting those in
	scale buildings may also be		c., d. and e. above that are
	appropriate, where they integrate		limited in scale, such as retail
	well with the landscape setting and		and food and beverage outlets
	do not dominate the natural	g.	transport connections
	landscape.		

More significant built development	
and other activities will be	
provided for in Trial Housing Area	
Overlays and an Edge Housing Area	
Overlay (refer below).	
Horseshoe Lake Reach will provide for a large stormwater b. ecological restoration	<u>nt</u>
management area with ecologically c. urban farms, communit	v
restored areas in a predominantly gardens and community	
open and natural environment, markets	¥.
including enhanced indigenous d. recreation activities, ed	ucation
habitat and mahinga kai activities and public ope	
opportunities. The remainder of space	
this Reach will be a predominantly e. visitor attractions,	
open natural environment and f. food and beverage outl	ots
provide for activities relating to g. community-based, educ	
productive use of the land. It is to and cultural-based activ	
provide a transition between the h. transport connections	ricios
naturalised and ecologically i. activities that are comp	atible
restored environment of the Green with a. – h. above and t	
Spine and the adjoining urban Character Outcomes for	
edges. A moderate density and Reach	
scale of built form is generally	
anticipated within this Reach.	
Large-scale buildings may also be	
appropriate, where they integrate	
well with the landscape setting and	
do not dominate the natural	
landscape.	
More significant built development	
and other activities will be	
provided for in Edge Housing Area	
Overlays and an Activity Area	
Overlay.	
Ōtākaro Loop Reach       This Reach is to provide for       a. recreation activities, put	hlic
Otakaro Loop Reach  Ihis Reach is to provide for activities within an open park-like  open space, visitor attra	
environment. It is to provide a and cultural experience	-
transition between the naturalised b. transport connections	_
and ecologically restored c. activities supporting activities	tivities
environment of the Green Spine in a. above that are limited	
and the adjoining urban edges. A scale, such as food and	
moderate density and scale of beverage outlets	
buildings are anticipated. Larger d. activities that are comp	atible
an activities and all and activities activities and activities activities activities and activities activities and activities activ	
buildings may be appropriate with a. and b. above, ar	
	r the
buildings may be appropriate with a. and b. above, ar	
<u>buildings may be appropriate</u> <u>with a. and b. above, ar</u> <u>where they integrate with the</u> <u>Character Outcomes for the control of the control </u>	

	More significant built development and other activities will be provided for in a Trial Housing Overlay and an Activity Area Overlay (refer below).	
Activity Area Overlay	Activity areas are where a larger scale of development is anticipated than elsewhere within the Zone, with structures clustered within the overall Activity Area. The character of each Activity Area will be influenced by the area within which it sits.	a. small scale retail activities b. entertainment activities c. those activities listed above in relation to the area within which the Activity Area is located
Trial Housing Area Overlay	Refer Policy 13.14.2.1.5	a. residential activities
Edge Housing Overlay	Refer Policy 13.14.2.1.5	a. residential activities
Landing Overlay	Landings will be located within the Green Spine at identified intervals along the Ōtākaro Avon River to provide interaction with the river, and a node of small-scale buildings and activities that support the recreational use of the Green Spine. Some will provide direct access to the Ōtākaro Avon River, depending upon the environment in which they are located.	a. public amenities b. recreation activities c. limited small-scale retail activities

### 13.14.2.1.2 Policy – Supporting Regeneration Activities

- a. Recognise that the process of regeneration is ongoing and adaptive, and provide for this through:
  - <u>i.</u> <u>enabling transitional activities and structures where these do not compromise the</u> <u>priority outcomes in Objective 13.14.2.1a.</u> or the Character outcomes and Intended <u>Activities indicated in Policy 13.14.2.1.1;</u>
  - <u>ii.</u> focusing the management of amenity effects on neighbouring properties and activities, predominantly at adjacent zone boundaries and boundaries of private properties that still exist within the Zone;
  - <u>iii.</u> <u>utilising a global consent process where appropriate for particular categories of large scale and ongoing activities;</u>
  - iv. updating the Development Plan in Appendix 13.14.6.1 to reflect the locations of facilities as they are developed; and
  - v. acknowledging that there will be some loss of indigenous biodiversity associated with the development of Landings and new infrastructure, except within inanga

spawning sites which will be protected, and recognising that over time there will be a significant net gain in indigenous biodiversity across the Corridor as a whole.

# 13.14.2.1.3 Policy – Providing for Stormwater Management, Flood Hazard Mitigation and Transport Infrastructure

- a. Provide for stormwater management and flood hazard mitigation and protection works when undertaken by or on behalf of the Council, the Canterbury Regional Council or the Crown, having regard to potential adverse effects;
- <u>b.</u> Avoid activities that would individually or cumulatively significantly compromise the provision and effective functioning and integrity of identified, existing and proposed stormwater, flood management and transport infrastructure; and
- <u>c.</u> Provide for indigenous flora, fauna, habitat, mahinga kai and amenity restoration and enhancement in the design of stormwater and flood hazard mitigation and protection works.

### 13.14.2.1.4 Policy – Continuation of Pre-Earthquake Activities

- a. Provide for residential activities and other existing activities on existing properties in private ownership in the Ōtākaro Avon River Corridor.
- b. Manage activities in the Ōtākaro Avon River Corridor to ensure effects on existing privately-owned residential properties within the Zone are generally consistent with those anticipated in the Alternative Zone specified in Appendix 13.14.6.2.

### 13.14.2.1.5 Policy - Residential Activities

- a. Provide for limited new clustered, tiny or small footprint housing and temporary and permanent residential activities in identified Trial Housing Areas to enable opportunities for testing and demonstrating adaptation to natural hazards and climate change, where these:
  - <u>i.</u> <u>are comprehensively designed in one plan for the whole Trial Housing location to:</u>
    - A. complement and integrate with the surrounding natural and cultural environment, including the intended indigenous natural environment of the <u>Ōtākaro Avon River Corridor;</u>
    - B. provide safe and social communal spaces; and
    - C. provide visually attractive buildings and structures.
  - ii. avoid unacceptable risk to life and property from natural hazards.
- b. Provide for limited new residential development in identified Edge Housing Area Overlays
   where these are designed to front on to the Ōtākaro Avon River Corridor and improve
   integration between the edge of existing neighbourhoods and the activities within the
   Zone.
- c. Other than in Trial Housing and Edge Housing Overlays, provide for one new residential unit on a site only where it is ancillary to, and required for, the primary activity on the site.

## 13.14.2.1.6 Policy - Design

- a. Provide for built development where it is of a design, scale and character that is consistent and integrated with the intended character of the area within which it is located, and which:
  - i. incorporates ecological enhancement planting to provide a high level of onsite amenity and mitigate effects on adjacent activities, and support an improved natural environment with increased native habitat and improved surface water quality;
  - <u>ii.</u> <u>complements the surrounding natural and cultural environment, including the intended indigenous natural environment of the Ōtākaro Avon River Corridor;</u>
  - <u>iii.</u> <u>incorporates onsite treatment of stormwater and/or integrates with wider</u> stormwater management systems where practicable;
  - <u>iv.</u> <u>achieves a high quality, visually attractive development when viewed from the street</u> and other public spaces;
  - v. provides accessible, safe, and efficient movement options for pedestrians, cyclists, and vehicles;
  - vi. maintains and enhances the natural character, indigenous biodiversity, health and life supporting capacity of water bodies and their margins;
  - vii. is designed to deter crime and encourage a sense of safety, reflecting the principles of CPTED;
- viii. manages the interface with adjacent residential and open space-zoned areas;
- ix. promotes active engagement with any adjacent streets or public spaces, and contributes to the vibrancy and attractiveness of those spaces;
- x. provides an adequate firefighting water supply; and
- xi. is designed and located so that it does not obstruct existing or potential customary access to areas of ecological enhancement planting.

### 13.14.2.1.7 Policy – Mana Whenua and the Ōtākaro Avon River Corridor

- a. Recognise the Ōtākaro Avon River as a taonga and a cultural landscape for which Te Ngāi Tūāhuriri exercise kaitiakitanga by ensuring values of cultural importance are managed, enhanced and/or protected.
- b. Manage activities within the Zone to restore the Ōtākaro Avon River Corridor for mahinga kai and to improve water quality, recognising that land use activities can have adverse impacts on water resources.
- <u>C.</u> Where resource consent is required, require earthworks within the Zone to be undertaken in accordance with cultural best practice, including the adoption of an Accidental Discovery Protocol, the training of contractors in identification of archaeological sites, cultural monitoring, recording and other measures as informed by mana whenua.
- d. Recognise that sites where evidence of historic Māori occupation is uncovered through earthworks or development activities are wāhi tapu to mana whenua and that the manner in which the earthworks and land development continue should be informed by cultural advice.
- <u>e.</u> <u>Provide for customary access for the purposes of mahinga kai as part of ecological restoration activities.</u>

#### 13.14.2.1.8 Policy - Natural Hazards

- a. Recognise the ability to comprehensively manage development within the Specific Purpose (Ōtākaro Avon River Corridor) Zone to mitigate increasing or transferring potential risk from natural hazards and provide for experimental approaches to living with water that can be applied elsewhere in New Zealand, particularly in response to climate change.
- b. Provide for structures within the High Flood Hazard Management Area in the Zone where the potential increased risk to people, property and infrastructure can be mitigated by locating and designing structure so as to:
  - <u>i.</u> <u>minimise potential flood damage or loss to buildings, servicing, and infrastructure</u> during an inundation hazard event;
  - ii. return functionality after an event;
  - iii. ensure safe and functional access and egress for the duration of the hazard event;
  - iv. be relocated if the future risk increases to an unacceptable level; and
  - v. avoid exacerbating the effects of the natural hazard or generating the need for new mitigation works to protect the structures.
- c. Provide compensatory flood storage where the land has been raised to avoid unacceptable flooding risk in High Flood Hazard Management Areas.
- d. When determining the level of risk, recognise that predictions about sea level rise indicate increased risk over time, and therefore adopt a precautionary approach when considering consent durations or conditions including requirements for the relocation or removal of structures.

#### Advice note:

This policy provides specific guidance for the management of structures within the High
Flood Hazard Management Area within the Specific Purpose (Ōtākaro Avon River Corridor)
Zone, in addition to the provisions in Chapter 5 relating to natural hazards. Rules which
implement this policy are also contained in Chapter 5.

#### 13.14.3 How to interpret and apply the rules

- a. The rules that apply to activities in the Specific Purpose (Ōtākaro Avon River Corridor)

  Zone are contained in the activity status tables (including any activity specific standards) in Rule 13.14.4.1 and the built form standards in Rule 13.14.4.2.
- b. The activity status tables and standards in the following chapters also apply to activities in the Specific Purpose (Ōtākaro Avon River Corridor) Zone except as specified in c. below:
  - 4 Hazardous Substances and Contaminated Land;
  - 5 Natural Hazards;
  - **6** General Rules and Procedures;
  - 7 Transport;
  - 8 Subdivision, Development and Earthworks;

- 9 Natural and Cultural Heritage; and
- 11 Utilities and Energy.
- c. Where undertaken by or on behalf of the Council, Canterbury Regional Council or the Crown, the rules in the following chapters:
  - 5 Natural Hazards;
  - **6.6** Water Body Setbacks;
  - 8.9 Earthworks;
  - 9.1 Indigenous Biodiversity and Ecosystems; and
  - 9.2 Landscapes and Natural Character

### do not apply to:

- i. New buildings and structures (including stopbanks) for the purposes of flood and/or bank erosion mitigation and/or protection;
- <u>ii.</u> The installation of stormwater management basins, swales or reticulated openchannel drainage, including necessary incidental equipment such as pumping stations; and
- iii. Any earthworks or indigenous vegetation clearance:
  - A. Associated with the above activities; or
  - B. Within a Landing Overlay identified on the Development Plan in Appendix 13.14.6.1; or
  - C. Associated with the creation of cycling and walking paths.
- d. Reference should also be made to any other applicable rules or constraints within other legislation or ownership requirements including the following:
  - i. Reserves Act 1977;
  - ii. Wildlife Act 1953;
  - iii. Conservation Act 1987;
  - iv. Regional rules under Canterbury Regional Council Plans;
  - v. Christchurch City Council Traffic and Parking Bylaw 2017;
  - vi. The Heritage New Zealand Pouhere Taonga Act 2014 in relation to any modification or destruction of archaeological sites;
  - vii. The Council Marine and River Facilities Bylaw 2017; and
  - viii. Canterbury Regional Council Navigation Safety Bylaws 2016.

## 13.14.4 Rules - Specific Purpose (Ōtākaro Avon River Corridor) Zone

#### 13.14.4.1 Activity status tables

#### 13.14.4.1.1 Permitted activities

- a. The activities listed below are permitted activities in the Specific Purpose (Ōtākaro Avon River Corridor) Zone if they meet the activity specific standards set out in the following table and the built form standards in Rule 13.14.4.2 unless otherwise specified.
- b. Activities may also be controlled, restricted discretionary, discretionary, non-complying or prohibited as specified in Rules 13.14.4.1.2, 13.14.4.1.3, 13.14.4.1.4, 13.14.4.1.5 and 13.14.4.1.6.

Activ	ity	Act	Activity specific standards		
<u>P1</u>	Recreation activity and/or recreation facility, excluding land-based motorised sport activities.	<u>a.</u>	Except for walking and cycling tracks, no permanent activity or facility shall be located within an area identified on the Development Plan in Appendix  13.14.6.1 as a:  i. Stormwater Management Area; ii. Stopbank; iii. City to Sea Path; iv. New pedestrian/cycle bridge; v. Proposed new road and bridge; or vi. Potential Road linkage.		
<u>P2</u>	Public amenities.	<u>a.</u>	Any building containing toilets and/or changing rooms shall be set back at least 20 metres from the boundary with a residential zone, the boundary of a site listed in Appendix 13.14.6.2, or the bank of any water body, as defined in the definition of "waterbody setback" and Appendix 6.11.5.3.		
<u>P3</u>	Retail activity within a Landing Overlay or Activity Area Overlay, as shown on the Development Plan in Appendix 13.14.6.1, excluding second-hand goods outlets and food and beverage outlets.		Shall cumulatively occupy no more than 70m² of GFA per Landing.  Shall cumulatively occupy no more than:  i. 350m² of GFA for the Activity Area Overlay in the Horseshoe Lake Reach;  ii. 150m² of GFA for the Activity Area Overlay in the Ōtākaro Loop Reach;  iii. 150m² of GFA for the Activity Area Overlay in the Green Spine.		
<u>P4</u>	Food and beverage outlets within a Reach or Landing Overlay as shown on the Development Plan in Appendix 13.14.6.1.	<u>a.</u>	Within the Horseshoe Lake Reach as shown on the Development Plan in Appendix 13.14.6.1:  i. Each outlet shall have a maximum of 250m² of GFA per building; and  ii. The combined GFA of all outlets shall not exceed 1,200m² within the Reach.  Within the Ōtākaro Loop Reach and Eastern Reaches as shown on the Development Plan in Appendix 13.14.6.1;		

<u>P5</u>	Ancillary offices.		<ul> <li>i. each outlet shall have a maximum of 250m² of GFA per building; and</li> <li>ii. The combined GFA of all outlets in the Ōtākaro Loop Reach shall not exceed 500m²; and</li> <li>iii. The combined GFA of all outlets in the Eastern Reaches shall not exceed 500m².</li> <li>Within a Landing Overlay as shown on the Development Plan in Appendix 13.14.6.1 the combined GFA of all outlets shall not exceed 70m² per Landing.</li> <li>Ancillary offices shall occupy no more than 250m² of GFA per building; or 10% of the GFA of all buildings on the same site used for the activity the office is ancillary to, whichever is the lesser.</li> </ul>
<u>P6</u>	Ancillary retail activity including food and beverage outlets.	<u>a.</u>	Ancillary retail activity shall cumulatively occupy no more than 250m² of GFA per building; or 10% of the GFA of all buildings on the same site used for the activity the retail is ancillary to, whichever is the lesser.
<u>P7</u>	Public artwork	<u>Nil</u>	
<u>P8</u>	Conservation activity.	<u>a.</u>	Any restoration planting shall be limited to indigenous plant species which are sourced from within the ecological district.
<u>P9</u>	Education activities and/or Education facility, either: a. Located within the Ōtākaro Loop Reach or Horseshoe Lake Reach as shown on the Development Plan in Appendix 13.14.6.1; or b. Limited to education activities that: i. are ancillary to conservation activities; or ii. increase awareness of the natural environment, conservation issues, historic heritage, or Ngāi Tahu culture.	<u>a.</u>	Where located outside of the Ōtākaro Loop Reach or Horseshoe Lake Reach as shown on the Development Plan in Appendix 13.14.6.1, the maximum cumulative GFA of all buildings associated with the activity shall be 150m².
P10	Park management activity and/or	a.	Shall have a maximum of 100m <sup>2</sup> of GFA per building;
	park management facility.	<u>b.</u>	and Shall not occur within a Landing Overlay or the Horseshoe Lake Reach as shown on the Development Plan in Appendix 13.14.6.1.
<u>P11</u>	Community market.	Nil	
P12	Customary harvesting.	Nil	
<u>P13</u>	Community gardens.	<u>a.</u>	Except for walking and cycling tracks, no permanent activity shall be located within an area identified on the Development Plan in Appendix 13.14.6.1 as a:  i. Stormwater Management Area;

	1		
			ii. Stopbank;
			iii. City to Sea Path;
			iv. New pedestrian/cycle bridge;
			v. Proposed new road and bridge; or
D4.4	Con monthing within a Londing	_	vi. Potential Road linkage.
<u>P14</u>	Car parking within a Landing	<u>a.</u>	Shall be limited to 20 at grade car parking spaces.
	Overlay.	۸۵	vice note:
		Au	vice note:  1. The minimum parking requirements in Chapter 7
			also apply.
P15	Entertainment activities located	a.	Where located within the Green Spine it shall not
1 13	either:	<u>u.</u>	include permanent buildings as part of the activity.
	a. in an Activity Area Overlay		morade permanente sanamas as pare or the activity.
	shown on the Development		
	Plan in Appendix 13.14.6.1; or		
	b. in the Green Spine shown on		
	the Development Plan in		
	Appendix 13.14.6.1.		
P16	Cultural activities, excluding the	Nil	
	open-air operation of heritage		
	vehicles, trains and machinery,		
	located:		
	a. within a Reach shown on the		
	<b>Development Plan in Appendix</b>		
	<u>13.14.6.1; or</u>		
	b. within the existing building on		
	Part Rural Section 33, held in		
	Computer Register CB159/132		
	(20 Templar Street).		
P17	Camping grounds, campervan parks	a.	Shall include no more than 10 cabins;
	and associated camp facilities.	b.	Except for walking and cycling tracks, no permanent
		_	activity shall be located within an area identified on
			the Development Plan in Appendix 13.14.6.1 as a:
			i. Stormwater Management Area;
			ii. Stopbank;
			iii. City to Sea Path;
			iv. New pedestrian/cycle bridge;
			v. Proposed new road and bridge; or
			vi. Potential Road linkage.
		<u>c.</u>	The activity shall be set back 20m from the bank of
			any water body, as defined in the definition of
D10	Residential unit for caretaker and	Nii	"waterbody setback" and Appendix 6.11.5.3.
<u>P18</u>	site management purposes only.	<u>Nil</u>	
P19	Rural tourism activity.	Nil	
P20	Maintenance and upgrade of	Nil	
1 20	existing flood and/or bank erosion		
	mitigation and protection works		
	and associated earthworks, where		
	undertaken by the Council,		
	and the country		

		1	
	Canterbury Regional Council or the		
	Crown.		
<u>P21</u>	Farming located in the Horseshoe	<u>a.</u>	All farming areas shall be fenced to exclude stock
	Lake or Eastern Reaches shown on		from water bodies and stormwater management
	the Development Plan in Appendix		areas as shown on the Development Plan in
	13.14.6.1.		Appendix 13.14.6.1.
P22	Grazing of animals until 01 July	a.	
	2024.	_	from water bodies and stormwater management
	===:		areas as shown on the Development Plan in
			Appendix 13.14.6.1.
P23	Any activities or facilities within a	a.	
123	residential unit established under	<u>u.</u>	of the applicable activity under the Residential
	Rule 13.14.4.1.3 RD5, located		Suburban or Residential Suburban Density Transition
			-
	within an Edge Housing Area		Zone Rule 14.4.
	Overlay shown on the		
	Development Plan in Appendix		
	13.14.6.1 which would be		
	permitted activities in the		
	Residential Suburban or Residential		
	<b>Suburban Density Transition Zone</b>		
	under Rules 14.4.1.1 P1, P13-P15,		
	<u>P25 – P28.</u>		
P24	Recreation activities on the surface	<u>a.</u>	Any activity shall exclude the use of motorised water
	of water and public amenities on		craft, except as specified in P25 below.
	the surface of water.		
P25	Use of motorised water craft.	<u>a.</u>	Shall be limited to:
			i. the Ōtākaro/Avon River in association with
			rowing events at Kerrs Reach; or
			ii. for emergency, safety or maintenance purposes.
P26	Plant nurseries located within a	a.	
	Reach identified on the	_	activity shall be located within an area identified on
	Development Plan in Appendix		the Development Plan in Appendix 13.14.6.1 as a:
	13.14.6.1.		i. Stormwater Management Area;
			ii. Stopbank;
			iii. City to Sea Path;
			iv. New pedestrian/cycle bridge;
			v. Proposed new road and bridge; or vi. Potential Road linkage.
P27	Community halls.	Nil	
<u>F27</u>	Community mans.	1411	<u>"</u>
D20	Boat ramps, jetties and recreational	Nil	il
<u>P28</u>	boat launching facilities located	1411	<u>u</u>
	within a Landing Overlay or Activity		
200	Area Overlay.		
P29	Recreational boat storage, sheds	Nil	<u>II</u>
	and boat repair and maintenance		
	facilities.		
<u>P30</u>	<b>Buildings for a permitted activity</b>	<u>Nil</u>	<u>il</u>
	that are removed by the 01 July		
	<u>2024.</u>		
-	·		

<u>P31</u>	Removal of any buildings, fences,	Nil	
	paths or other debris undertaken		
	by or on behalf of the Council,		
	Canterbury Regional Council or the		
	Crown.		
<u>P32</u>	Any activities or facilities on a site	<u>a.</u>	The built form standards in Rule 13.14.4.2 do not
	listed in Appendix 13.14.6.2 and		apply.
	identified with an Alternative Zone	<u>b.</u>	The activity shall meet the applicable activity specific
	of RS or RSDT, which are permitted		standards and built form standards of the applicable
	activities under Residential		Alternative Zone.
	Suburban Zone or Residential		
	<b>Suburban Density Transition Zone</b>		
	Rule 14.4.1.1 P1, P13 – P15, P25 –		
	P28.		
P33	Any activities or facilities on a site	<u>a.</u>	The built form standards in Rule 13.14.4.2 do not
1	listed in Appendix 13.14.6.2 and	-	apply.
	identified with an Alternative Zone	b.	The activity shall meet the applicable activity specific
	of RMD, which are permitted	===	standards and built form standards of the Residential
	activities under Residential		Medium Density Zone.
	Medium Density Zone Rule 14.5.1.1		- Constant Density Zenter
	P1, P4 – P6, P16 – 17, P20 – P21.		
P34	Commercial activities that occur	Nil	
<u> </u>	within an existing commercial	1411	
	building on the following sites		
	listed in Appendix 13.14.6.2:		
	a. Part Lot 1 DP 785 (47 Rawson		
	Street); or		
	b. Lots 1 -2 DP 23072 (615 Pages		
	Road).		
<u>P35</u>	Commercial activities on the	<u>Nil</u>	
	following sites listed in Appendix		
	<u>13.14.6.2:</u>		
	a. Lot 18 DP 16283 (485 New		
	Brighton Road) and Lot 1 DP 9286		
	(487 New Brighton Road).		
<u>P36</u>	Alterations and additions, to	<u>a.</u>	The activity shall meet the applicable site coverage
	existing commercial buildings;		built form standards for the Alternative Zone listed
	accessory buildings; or built		for that site in Appendix 13.14.6.2.
	structures; on the following sites		
	listed in Appendix 13.14.6.2:		
	a. Part Lot 1 DP 785 (47 Rawson		
	Street;		
	b. Lot 18 DP 16283 (485 New		
	Brighton Road) and Lot 1 DP		
	9286 (487 New Brighton Road);		
	or		
	c. Lots 1 – 2 DP 23072 (615 Pages		
	Road).		
P37	Spiritual activities on the following	Nil	
	sites listed in Appendix 13.14.6.2:		

	a. Part Lot 1 DP 12070 and Part		
	Lot 2 DP 26713 (122 Avonside		
	Drive).		
<u>P38</u>	Alterations and additions to	<u>a.</u>	The activity shall meet the applicable site coverage
	existing buildings or built		built form standards for the Alternative Zone listed
	structures; on the following sites		for that site in Appendix 13.14.6.2.
	listed in Appendix 13.14.6.2:		
	a. Part Lot 1 DP 12070 and Part		
	<u>Lot 2 DP 26713 (122 Avonside</u>		
	<u>Drive).</u>		
P39	Storage of heavy vehicles, on a site	<u>a.</u>	No more than one vehicle shall be stored on the site.
	listed in Appendix 13.14.6.2.		
<u>P40</u>	Dismantling, repair, or storage of	<u>a.</u>	The vehicles and/or boats shall be owned by people
	motor vehicles and boats on a site		who live on the same site.
	listed in Appendix 13.14.6.2.		
<u>P41</u>	Preschools on Lot 49 DP 15044 (333	<u>a.</u>	The built form standards in Rule 13.14.4.2 do not
	River Road), listed in Appendix		apply.
	<u>13.14.6.2.</u>	<u>b.</u>	The activity shall meet the applicable activity specific
			standards in Rule 14.4.1.1 P17 and the built form
			standards of the Residential Suburban Zone in Rule
			<u>14.4.2.</u>
<u>P42</u>	<b>Emergency service facilities located</b>	Nil	
	within a Reach shown on the		
	<b>Development Plan in Appendix</b>		
	<u>13.14.6.1.</u>		
<u>P43</u>	Public transport facilities, excluding	Nil	
	park and ride facilities, within a		
	Reach as shown on the		
	<b>Development Plan in Appendix</b>		
	<u>13.14.6.1.</u>		

## 13.14.4.1.2 Controlled activities

- <u>a.</u> The activities listed below are controlled activities.
- <u>b.</u> <u>Discretion to impose conditions is restricted to the matters over which control is reserved, as set out in the following table:</u>

<u>Activ</u>	ity	The	The matters over which Council reserves its control:	
<u>C1</u>	Flood management infrastructure, including new buildings, structures and stopbanks for the purposes of flood and/or bank erosion mitigation and/or protection including associated earthworks and indigenous vegetation clearance, where undertaken by or on behalf of the Council, Canterbury Regional Council or the	<u>a.</u> <u>b.</u>	Development Plan – Rule 13.14.5.1 Green Spine Infrastructure – Rule 13.14.5.2	
<u>C2</u>	Crown.  Stormwater management infrastructure, including stormwater management basins, wetlands, swales, pipes, or reticulated open channelised drainage, and necessary incidental equipment such as pumping stations, and associated earthworks and indigenous vegetation clearance where undertaken by or on behalf of the Council, Canterbury Regional Council or the Crown.	<u>a.</u> <u>b.</u>	Development Plan – Rule 13.14.5.1 Green Spine Infrastructure – Rule 13.14.5.2	
<u>C3</u>	Any earthworks or indigenous vegetation clearance within a Landing Overlay identified on the Development Plan in Appendix 13.14.6.1 where undertaken by or on behalf of the Council, Canterbury Regional Council the Crown, except where provided for under Rule 13.14.4.1.3 RD7.		Green Spine Infrastructure – Rule 13.14.5.2	
<u>C4</u>	Any earthworks or indigenous vegetation clearance associated with the creation of walking and cycling paths, where undertaken by or on behalf of the Council, Canterbury Regional Council or the Crown.	<u>a.</u>	Green Spine Infrastructure – Rule 13.14.5.2	
<u>C5</u>	Any activities or facilities within a residential unit established under Rule 13.14.4.1.3 RD5, located within an Edge Housing Area	<u>a.</u>	The matters of control for the applicable activity or facility listed in the Residential Suburban Density Transition Zone, Rule 14.4.1.2.	

Overlay shown in Appendix	
13.14.6.1, which would be	
controlled activities in the	
<b>Residential Suburban Density</b>	
Transition Zone.	

## 13.14.4.1.3 Restricted discretionary activities

- <u>a.</u> The activities listed below are restricted discretionary activities.
- b. Discretion to grant or decline consent and impose conditions is restricted to the matters of discretion set out in Rule 13.14.5, as set out in the following table:

				The Council's discretion shall be limited to the following matters:		
RD1	<u>a.</u>	Any activity listed in Rule 13.14.4.1.1 P1 – P43 and Rule 13.14.4.1.3 RD2 – RD7 that does not meet one or more of the built form standards in Rule 13.14.4.2, unless otherwise specified.  Any application arising from this rule shall not be publicly	<u>a.</u>		relevant to the built form standard that is not t:  Road boundary setback – Rule 13.14.5.3 Internal boundary setback – Rule 13.14.5.4 Outdoor storage areas – Rule 13.14.5.5 Fencing – Rule 13.14.5.6 Recession planes – Rule 13.14.5.7 Water supply for firefighting – Rule 13.14.5.8 Ecological enhancement planting – Rule 13.14.5.9	
RD2	<u>a.</u>	notified.  Any activity listed in Rule  13.14.4.1.1 P2 that does not meet the activity specific standards.	<u>a.</u>	<u>Pul</u>	olic amenities – Rule 13.14.5.10	
	<u>b.</u>	Any application arising from this rule shall not be publicly notified.				
RD3	<u>a.</u> <u>b.</u>	Any activity listed in Rule 13.14.4.1.1 P14 that does not meet the activity specific standards.  Any application arising from this rule shall not be publicly	<u>a.</u>	On	site car parking – Rule 13.14.5.11	
RD4	13.14 not m	notified. ctivity listed in Rules 4.1.1 P24 or P25 that does eet one or more of the ty specific standards.	<u>a.</u> <u>b.</u> <u>c.</u>	Act 13. Witide	velopment Plan – Rule 13.14.5.1 civities on the surface of water bodies – Rule 14.5.12 thin a site of Ngāi Tahu cultural significance ntified in Appendix 9.5.6 – Rule 9.5.5 as evant to the site classification.	
RD5	<u>a.</u>	Residential units located within an Edge Housing Area Overlay shown on the	<u>a.</u>		ge and Trial Housing residential design nciples – Rule 13.14.5.13	

	<u>b.</u>	Development Plan in Appendix 13.14.6.1.  Any application arising from this rule shall not be publicly notified.		
RD6	<u>a.</u>	Residential units located within a Trial Housing Area Overlay shown on the Development Plan in Appendix 13.14.6.1, including where these activities occur on the surface of water.  Any application arising from this rule shall not be	<u>a.</u>	Edge and Trial Housing residential design principles – Rule 13.14.5.13
RD7	vegetat Landing an inan in Appe underta Council	publicly notified.  thworks or indigenous ion clearance within a goverlay within or adjoining ga spawning site identified endix 13.14.6.3, where aken by or on behalf of the graph or the Crown.	<u>a.</u> <u>b.</u>	Green Spine Infrastructure – Rule 13.14.5.2 Inanga spawning sites – Rule 13.14.5.14

## 13.14.4.1.4 Discretionary activities

a. The activities listed below are discretionary activities.

Activ	ity
<u>D1</u>	Any activity not provided for as a permitted, controlled, restricted discretionary, non- complying or prohibited activity within a Reach or Landing Overlay shown on the Development
	Plan in Appendix 13.14.6.1.
<u>D2</u>	Major sports facility, excluding those specified in Rule 13.14.4.1.1 P28 – P29.
<u>D3</u>	Any activity listed in Rule 13.14.4.1.1 P1 – P43 and Rule 13.14.4.1.3 RD2 – RD7 that does not comply with Built Form Standards 13.14.4.2.2, 13.14.4.2.6 or 13.14.4.2.7, unless otherwise
	specified in Rule 13.14.4.1.5 NC11.

## 13.14.4.1.5 Non-complying activities

<u>a.</u> The activities listed below are non-complying activities.

Activit	Activity			
NC1	Intensive farming (excluding land-based aquaculture).			
NC2	Industrial activity.			
NC3	Trade supplier.			
NC4	Yard-based supplier, except as specified within P26.			

NC5	Service industry.			
NC6	Warehousing and distribution activities.			
<u>NC7</u>	Commercial services.			
NC8	High technology industrial activity.			
<u>NC9</u>	Trade and industry training activities.			
<u>NC10</u>	Second-hand goods outlet.			
NC11	Buildings in the Green Spine, as shown in the Development Plan in Appendix 13.14.6.1, that do			
	not meet Rule 13.14.4.2.6 where the height is over 10 metres, excluding residential activities			
	in an Edge Housing Area Overlay.			
<u>NC12</u>	Any residential activity that is not otherwise specified in Rule 13.14.4.1.1 P18, P32, P33 or Rule			
	<u>13.14.4.1.3</u> RD5 or RD6.			
<u>NC13</u>	Heavy industrial activity.			
<u>NC14</u>	Quarrying activity.			
NC15	Any activity listed in Rule 13.14.4.1.1 P1 – P42 that is located within the Green Spine, as shown			
	in the Development Plan in Appendix 13.14.6.1, (excluding within a Landing Overlay), that			
	does not meet Rule 13.14.4.2.10a.i.			
<u>NC16</u>	Any activity not provided for as a permitted, controlled, restricted discretionary, discretionary			
	or prohibited activity within the Green Spine, as shown in the Development Plan in Appendix			
	13.14.6.1, (excluding within a Landing Overlay).			

## 13.14.4.1.6 Prohibited activities

There are no prohibited activities.

## 13.14.4.2 Built form standards

## 13.14.4.2.1 Road boundary setback

a. The minimum building setback from a road boundary shall be as follows:

	Applicable to	<u>Standard</u>
<u>i.</u>	All buildings in relation to road boundaries, unless specified in ii., iii., iv., v. or vi. Below.	5 metres
<u>ii.</u>	Road boundaries with a State Highway.	20 metres
iii	Sites in a Reach where the road-facing façade of the building is at least 40% glazed, and the internal space behind the glazing is used for retail activities or entertainment activities.	<u>Nil</u>
<u>iv.</u>	Area Overlay as shown on the Development Plan in Appendix 13.14.6.1.	4.5 metres
<u>v.</u>	Road boundaries with local roads in the Green Spine shown on the Development Plan in Appendix 13.14.6.1.	10 metres
<u>vi.</u>	Buildings within a Landing Overlay identified on the Development Plan in Appendix 13.14.6.1.	Nil

## 13.14.4.2.2 Boundary setback from Development Plan Infrastructure

a. The minimum building setback from the infrastructure listed below shall be as follows:

	Applicable to	<u>Standard</u>
<u>i.</u>	A. Stormwater Management Areas; and B. Stopbanks outside a Landing Overlay as shown on the Development Plan in Appendix 13.14.6.1, or as-built.	15 metres
ii.	<ul> <li>A. Stopbanks within a Landing Overlay;</li> <li>B. new pedestrian/cycle bridges;</li> <li>C. City to Sea Path;</li> <li>D. Proposed new roads and bridges; and</li> <li>E. Potential road linkage as shown on the</li> <li>Development Plan in Appendix 13.14.6.1.</li> </ul>	<u>5 metres</u>

#### 13.14.4.2.3 Internal boundary setback

a. The minimum building setback and parking area setback from an internal boundary shall be as follows:

	Applicable to	<u>Standard</u>
<u>i.</u>	All buildings or parking areas, unless specified in ii., iii. and iv. Below.	<u>5 metres</u>
ii.	Residential units, accessory buildings and associated parking areas located within an Edge Housing Area Overlay as shown on the Development Plan in Appendix 13.14.6.1.	<ul> <li>a. 2 metres from an internal boundary with a residential zone;</li> <li>b. 1 metre from an internal boundary with a site in an Edge Housing Area Overlay</li> </ul>
<u>iii.</u>	Buildings, or parking areas, other than for residential activities, that adjoin a residential or open space zone.	10 metres
iv.	Buildings, or parking areas, other than for residential activities, that adjoin a site listed in Appendix 13.14.6.2 which is in private ownership.	10 metres

## **13.14.4.2.4 Outdoor storage**

- a. Any outdoor storage area shall not be located within the minimum setbacks specified in Rules 13.14.4.2.1, 13.14.4.2.2 and 13.14.4.2.3.
- b. Outdoor storage areas shall be screened from adjoining sites, roads, cycleways and walkways by either planting, wall(s), fence(s), or any combination of these, to at least 1.8 metres in height along the length of the storage area. Where such screening is by way of planting it shall be for a minimum depth of 3 metres.

#### 13.14.4.2.5 Fencing

a. The maximum height of any fence in the Green Spine shall be 1.2 metres.

- b. The maximum height of any internal boundary fence in any of the Reaches shall be 1.8 metres, except that the maximum height for any fence adjoining a public open space shall be 1.2 metres.
- c. The maximum height of any road boundary fence in any of the Reaches shall be 1.2 metres
- <u>d.</u> The rules in a. and c. above do not apply to predator proof fencing required for an ecosanctuary.

### 13.14.4.2.6 Building height

a. The maximum height of any building shall be as follows, except that this shall not apply to activities specified in Rule 13.14.4.1.1 P30:

	Applicable to	<u>Standard</u>
<u>i.</u>	Buildings within the Green Spine.	8 metres
ii.	Residential units located within an Edge Housing Area Overlay	8 metres
	or a Trial Housing Area Overlay.	
iii.	Buildings located within the Ōtākaro Loop Reach, Horseshoe	12 metres
	Lake Reach or Eastern Reaches, except where specified in ii.	
	above.	

## 13.14.4.2.7 Building footprint, site coverage and impervious surfaces

a. The maximum single building footprint, site coverage of all buildings, and area covered by impervious surfaces, shall be as follows, except that this shall not apply to activities specified in Rule 13.14.4.1.1 P30, P36 and P38:

	Applicable to the areas shown within the	<u>A</u>	<u>B</u>	<u>c</u>
	<b>Development Plan in Appendix 13.14.6.1</b>	(Single	(Site	(Impervious
	as follows:	building	coverage)	surfaces)
		footprint)		
<u>i.</u>	Green Spine, except where specified in	100m <sup>2</sup>	<u>5%</u>	<u>10%</u>
	iv. to vii. below			
<u>ii.</u>	Ōtākaro Loop Reach or Horseshoe Lake	250m <sup>2</sup>	<u>15%</u>	<u>30%</u>
	Reach, except where specified in iv., vi.			
	or vii. below			
<u>iii.</u>	Eastern Reaches, except where specified	150m <sup>2</sup>	10%	<u>5%</u>
	in vi. or vii. below			
<u>iv.</u>	<b>Activity Area Overlay</b>	350m <sup>2</sup>	<u>25%</u>	30%
<u>v.</u>	Landing Overlay	150m <sup>2</sup>	<u>25%</u>	30%
vi.	<b>Edge Housing Area Overlay</b>	N/A	<u>35%</u>	N/A
<u>vii.</u>	Trial Housing Area Overlay	N/A	N/A	N/A

### 13.14.4.2.8 Recession planes

a. Where an internal site boundary adjoins a residential zone, no part of any building shall project beyond a building envelope contained by a recession plane measured from any point 2.3 metres above the internal site boundary in accordance with the applicable diagram in Appendix 18.11.3.

- b. Where an internal site boundary adjoins a site listed in Appendix 13.14.6.2, which is in private ownership, no part of any building shall project beyond a building envelope contained by a recession plane measured from any point 2.3 metres above the internal site boundary in accordance with the diagram in Appendix 18.11.3 that applies to the Alternative Zone listed for that site listed in Appendix 13.14.6.2.
- c. Where an internal site boundary adjoins the boundary with an Edge Housing Area Overlay shown on the Development Plan in Appendix 13.14.6.1, no part of any building shall project beyond a building envelope contained by a recession plane measured from any point 2.3 metres above the internal site boundary in accordance with Diagram B in Appendix 18.11.3.

#### 13.14.4.2.9 Water supply for firefighting

- a. Provision for sufficient water supply and access to water supplies for firefighting shall be made available to all buildings (excluding accessory buildings that are not habitable buildings) via Council's urban reticulated system (where available) in accordance with the New Zealand Fire Service Firefighting Water Supplies Code of Practice (SNZ PAS: 4509:2008).
- b. Where a reticulated water supply compliant with SNZ PAS:4509:2008 is not available, or the only supply available is the controlled restricted rural type water supply which is not compliant with SNZ PAS:4509:2008, water supply and access to water supplies for firefighting shall be in accordance with the alternative firefighting water sources provisions of SNZ PAS 4509:2008.

#### 13.14.4.2.10 Ecological enhancement planting

a. Ecological enhancement planting shall be provided as follows, except that this shall not apply to activities specified in Rule 13.14.4.1.1 P30:

	<u>Standard</u>
<u>i.</u>	A minimum of 10% of the net site area shall be planted and maintained with at least 75% being indigenous vegetation that is sourced from within the ecological district, comprising a combination of trees, shrubs and ground cover species.  Planting may include some ancillary lawn or other amenity features not exceeding 10% of the planted area, set aside as landscaped or open space areas.  This rule does not apply to outdoor recreation activities not involving buildings, or to public amenities.

	<u>Standard</u>
ii.	On sites adjoining a Residential Zone, or sites adjoining a residential activity on a site listed in Appendix 13.14.6.2, a minimum 2 metre wide ecological enhancement planting area shall be provided adjacent to the shared boundary, except that this shall not apply to residential activities proposed in the Edge Housing Area Overlay or Trial Housing Area Overlay as shown on the Development Plan in Appendix 13.14.6.1. The ecological enhancement planting areas shall be planted with at least 75% indigenous vegetation comprising a combination of trees, shrubs and ground cover species.
<u>iii.</u>	All ecological enhancement planting required by these rules shall be in accordance with Part A of Appendix 6.11.6 of Chapter 6.

#### 13.14.4.2.11 Car Parking

- a. Car parking spaces shall be located at the rear or side of buildings on a site, except for car parking spaces associated with a residential activity.
- b. One indigenous tree shall be planted for every 5 ground level uncovered car parking spaces provided on a site.
- c. Where a car parking area is greater than 5000m², car parking shall be divided into areas of no more than 2500m² in area, with car parking areas being separated from each other by a minimum 2 metre wide ecological enhancement planting area planted in accordance with Rule 13.14.4.2.10.

#### 13.14.5 Rules – Matters of control and discretion

- a. When considering applications for controlled activities, the Council's power to impose conditions is restricted to the matters over which control is reserved in the relevant rule, and as set out for that matter below.
- b. When considering applications for restricted discretionary activities, the Council's power to decline consent, or to grant a consent and impose conditions, is restricted to the matters over which discretion is restricted in the relevant rule and as set out for that matter below.

#### 13.14.5.1 Development Plan

- a. The extent to which the activity:
  - i. Is in accordance with the Development Plan in Appendix 13.14.6.1;
  - ii. Is consistent with the general character description of the area within which it is located, with reference to Policy 13.14.2.1.1;
  - iii. Relates to or integrates visually with any other existing or consented development within the area;
  - iv. May have adverse effects on the water body and water body margins, ecosystems, biodiversity corridors and riparian planting, water quality and stormwater management; and

- v. Departs from the Development Plan because to do so provides better outcomes in terms of indigenous ecological enhancement and mahinga kai opportunities.
- b. Whether the activity will compromise the provision or function of any area identified as a: Stormwater Management Area; Stopbank; City to Sea Path; new pedestrian/cycle bridges; proposed new roads and bridge; or potential road linkages within the Development Plan in Appendix 13.14.6.1.
- c. Whether the activity better responds to current and future natural hazard risks and enables an adaptive management approach.

#### 13.14.5.2 Green Spine Infrastructure

- a. The extent to which the activity is in accordance with the Development Plan in Appendix 13.14.6.1.
- b. Whether the proposal recognises and/or provides for the context and values of historic and cultural significance and the relationship, culture and traditions of Ngāi Tahu/ mana whenua, and in particular the maintenance and enhancement of water quality and mahinga kai values.
- c. The extent to which the design enables recreational and amenity enhancement opportunities.
- d. Any adverse visual impact of the activity on open space and any neighbouring sites and public places, and any mitigation proposed.
- e. The potential effects of earthworks associated with construction of buildings and infrastructure, both within and surrounding the site, including increased erosion and sedimentation, noise, dust and traffic, and any mitigation proposed.
- <u>f.</u> The adequacy and appropriateness of measures proposed to reinstate the area affected by the works post construction.
- g. The extent to which planting and landscaping is proposed that will restore and enhance the ecological and landscape integrity of the site and provide increased natural habitat for mahinga kai and an increase in net indigenous biodiversity, particularly where Sites of Ecological Significance are affected.
- h. The extent to which the proposal has been designed to naturalise the river bank and water edges, including form and planting.
- i. The extent to which hard or engineered banks and in-river works are avoided or minimised in the location and design of walking and cycling tracks, and landings, to minimise adverse effects on aquatic and riparian margin ecology, and increase positive effects (e.g. through riparian planting) on the river.
- j. Whether the proposed stormwater management areas and stopbanks have been designed to reduce adverse geotechnical effects on adjacent properties.
- k. Whether the activity compromises the integrity and function of a stopbank.
- I. The matters set out in Rule 9.5.5 in relation to Ngai Tahu values and the natural environment.
- m. Where relevant to the proposal, the extent to which the activity aligns with the Indicative Stopbank cross section in Appendix 13.14.6.1.
- n. In relation to the removal of any indigenous vegetation within Sites of Ecological
  Significance listed in Schedule A of Appendix 9.1.6.1, those matters set out in Rule 9.1.5.2.
- o. The extent to which the qualities of the significant feature (7.0 Waikākāriki/Horseshoe Lake and 8.1 and 8.3 Ōtākaro/Avon River) will be maintained or enhanced.
- <u>Where within an area of natural character in the coastal environment identified in Chapter 9, Appendix 9.2.9.2:</u>
  - <u>i.</u> the extent to which the proposal is consistent with preserving the natural character qualities of the coastal environment; and

- ii. whether any restoration or rehabilitation of the natural character of the coastal environment is proposed.
- <u>q.</u> The extent to which the proposal provides public access and access for customary use to and along the Ōtākaro Avon River.
- <u>r.</u> Whether the development incorporates CPTED principles as required to achieve a safe, secure environment.
- <u>s.</u> Whether the transfer of flood waters and impact on land drainage in surrounding areas avoids creating unacceptable risk.
- <u>t.</u> The adequacy of the measures to be implemented during construction concerning the accidental discovery of archaeological sites or artefacts including the training of contractors, cultural monitoring and consistency with the Mahaanui lwi Management Plan, including the need for an Accidental Discovery Protocol.
- <u>u.</u> The extent to which access for maintenance to or along the water body is not impeded.
- v. The extent to which existing vegetation is to be retained.

#### 13.14.5.3 Road boundary setback

- a. Whether the reduced setback:
  - i. Will adversely affect the compatibility of the buildings with the character and amenity values anticipated in the Zone;
  - ii. Compromises the safety or functioning of the road;
  - iii. Will be mitigated by visual screening, topography, location, or design and appearance of the building;
  - iv. Provides for continuity of facades along the street frontage;
  - v. Provides visual interest appropriate to the context and character of the site and surrounds;
  - vi. Results in the visual prominence of vehicles and parking areas through the use of space for car parking, vehicle manoeuvring or loading; and
  - vii. Is necessary due to functional requirements and/or the form, scale and design of existing buildings on the site.

#### 13.14.5.4 Internal boundary setback

- a. The extent to which building intrusion into the setback will result in:
  - i. Adverse visual effects on adjoining residents or other users of the adjoining site(s);
  - ii. Impacts on the privacy of an adjoining site;
  - iii. Impacts on the activities undertaken within the space affected;
  - iv. Potential for activities within the building to give rise to disturbance to neighbours or nuisance effects; and
  - v. A more efficient, practical and better use of the balance of the site.
- <u>b.</u> The extent to which the provision of planting or screening will mitigate adverse effects of the encroachment.
- c. Whether the development is designed and laid out to promote a safe environment and reflects CPTED principles.
- d. Within an Edge Housing Area Overlay and Trial Housing Area Overlay shown in the Development Plan in Appendix 13.14.6.1, whether the development has been designed as part of a comprehensive scheme involving terrace, or otherwise attached, housing.

#### 13.14.5.5 Outdoor storage areas

- a. The extent to which:
  - i. The quality and form of fencing, landscaping or other screening minimises the visual effects of outdoor storage as viewed from the street or an adjoining property; and
  - ii. The materials or goods stored within the setback have an adverse visual effect.

### 13.14.5.6 Fencing

- a. Whether the fencing:
  - i. Maintains visibility between the ground floor of the building and the road or public space;
  - ii. Addresses CPTED principles in respect to the location, height and design of the fence; and
  - iii. Takes into account any operational, accessibility and security requirements.

#### 13.14.5.7 Recession planes

- a. The extent to which the recession plane intrusion:
  - Will result in overshadowing of adjoining sites and reduced sunlight and daylight admission to internal living spaces and external living spaces beyond that anticipated by the recession plane;
  - ii. Impacts on the privacy of an adjoining site; and
  - iii. Is mitigated by the extent and quality of any landscaping proposed.
- b. The nature of activities undertaken within any space affected by increased shadowing caused by any proposed building or alteration to a building.
- c. Whether development on the adjoining site, such as large building setbacks, location of outdoor living spaces, or separation by land used for vehicle access, reduces the need for protection of adjoining sites from overshadowing.

#### 13.14.5.8 Water supply for fire fighting

a. Whether sufficient firefighting water supply is available to ensure the health and safety of the community, including neighbouring properties.

#### 13.14.5.9 Ecological Enhancement Planting

- a. The extent to which the proposed ecological enhancement planting:
  - i. achieves a high level of onsite amenity while minimising the visual effects of activities and buildings on the surroundings;
  - ii. supports the growth of other vegetation and the restoration of habitat for indigenous species;
  - iii. is protected through the provision of space, or other methods, including plant protection barriers; and
  - iv. recognises and provides for Ngāi Tahu/mana whenua values through the inclusion of indigenous species that support the establishment of ecological corridors, mahinga kai and general ecological restoration.

- b. The extent to which the non-compliance is mitigated through the design, scale and type of landscaping proposed, including the species used.
- c. The appropriateness and design of landscaping having regard to the potential adverse effects on safety for pedestrians and vehicles.

#### 13.14.5.10 Public amenities

- a. For public amenity buildings containing toilets and/or changing rooms, whether the reduced setback will:
  - i. Detract from the amenity of adjoining residents and give rise to nuisance effects;
  - ii. Promote a safe physical environment and reflect CPTED principles; and
  - iii. Provide an appropriate separation from stormwater management areas and water bodies to avoid adversely impacting cultural values.

#### 13.14.5.11 Onsite car parking

- a. The extent to which the car parking area:
  - i. Will be visually prominent in the surrounding environment;
  - ii. Is of a scale that will detract from the general character of the area within which it is located, as outlined in Policy 13.14.2.1.1;
  - iii. Will give rise to nuisance effects;
  - <u>iv.</u> Will be designed and landscaped to mitigate visual effects, including consideration of the General Rules and Procedures, <u>Appendix 6.11.6</u>, Part B: Tree species information and guidance only, non-statutory requirements;
  - v. Will promote a safe physical environment and reflect CPTED principles; and
  - vi. May impact on cultural considerations including provision for the integrated management of stormwater, impacts on access and extent of indigenous planting and habitats, and the relationship to sites and features that are wāhi tapu and wāhi taonga.

#### 13.14.5.12 Activities on the surface of water bodies

- a. The extent to which activities on the surface of the water body will, on their own, and cumulatively, adversely affect:
  - i. The natural values of water bodies and their margins;
  - ii. Margin and bank stability and the likelihood of erosion;
  - iii. Wildlife, including disturbance to nesting, feeding or spawning sites;
  - iv. Residents in adjoining residential zones, particularly in terms of noise impacts;
  - v. Public access to the water body and potential congestion where vessels are loaded and unloaded; and
  - vi. Ngāi Tahu/mana whenua cultural values, including indigenous biodiversity and mahinga kai.

#### 13.14.5.13 Edge and Trial Housing residential design principles

a. The extent to which the design of the development will complement the surrounding natural and cultural environment, including the intended indigenous natural environment of the Ōtākaro Avon River Corridor and any features or sites of significance to Ngāi Tahu.

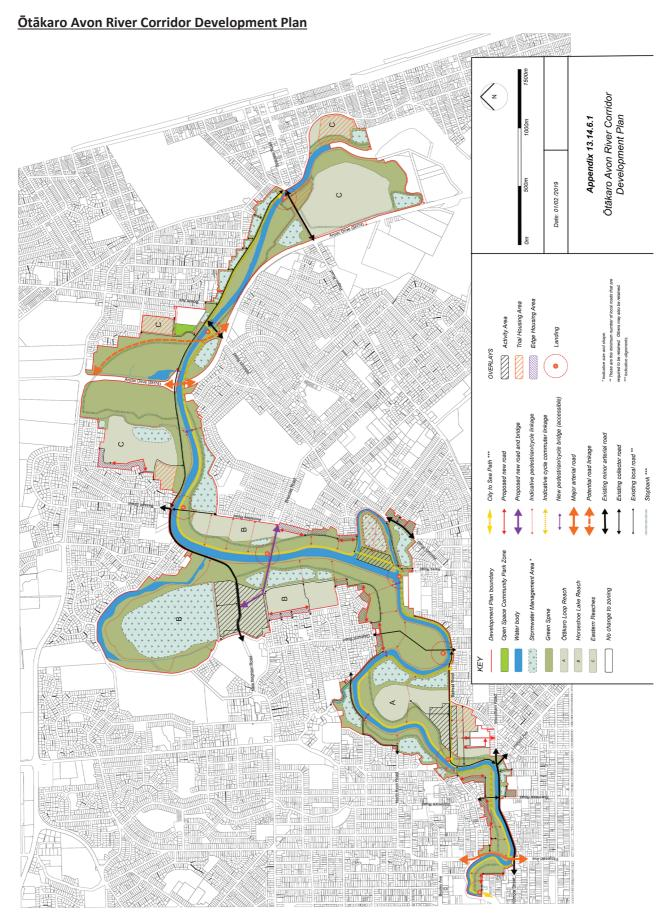
- b. The extent to which the development contributes to the adjacent street and public open spaces (including the Ōtākaro Avon River) within the Ōtākaro Avon River Corridor being lively, safe and attractive, including:
  - The extent to which the development orientates building frontages including entrances and windows to habitable spaces toward the street and adjacent public open spaces;
  - ii. The avoidance of garages or parking areas that will dominate the frontage of the development; and
  - iii. The degree to which fencing enables interaction between the house and public space.
- c. The incorporation of CPTED principles to achieve a safe, secure environment, including the extent to which the development:
  - i. provides for views over, and passive surveillance of, adjacent public and publicly accessible open spaces;
  - ii. clearly demarcates boundaries of public and private space;
  - iii. makes pedestrian entrances and routes readily recognisable; and
  - iv. provides for good visibility with clear sightlines and effective lighting.
- d. The extent to which the design and scale of the development results in adverse visual and amenity effects on adjoining residential sites.
- e. The extent to which the development provides communal open spaces that are accessible, usable and attractive for the residents.
- <u>f.</u> The appropriateness of the extent and design of landscaping and open spaces within the development.
- g. In addition, for Trial Housing:
  - i. The extent to which the development is comprehensively designed and clustered;
  - ii. Where adjacent to an existing residential area, the extent to which it visually integrates with the adjacent existing residential development;
  - <u>iii.</u> Where relevant, the extent to which the development provides opportunities for testing and demonstrating adaptation of housing to natural hazards and climate change; and
  - iv. the development achieves visual interest through the use of architectural detailing, glazing, verandas and balconies, variation of materials, breaks up long and bulky building forms and limits the length of continuous rooflines.

#### 13.14.5.14 Inanga spawning sites

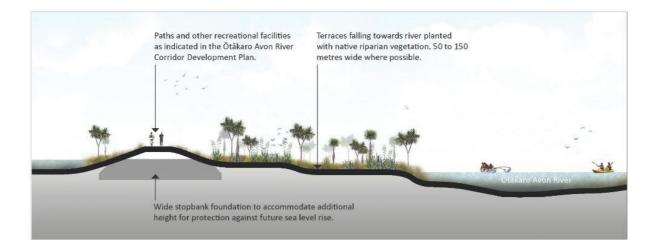
<u>a.</u> The extent of loss of inanga spawning grounds, whether it is possible to provide replacement habitat, and the degree to which it can and is to be provided.

## 13.14.6 Appendices

## Appendix 13.14.6.1 Development Plan and Stopbank Cross-section



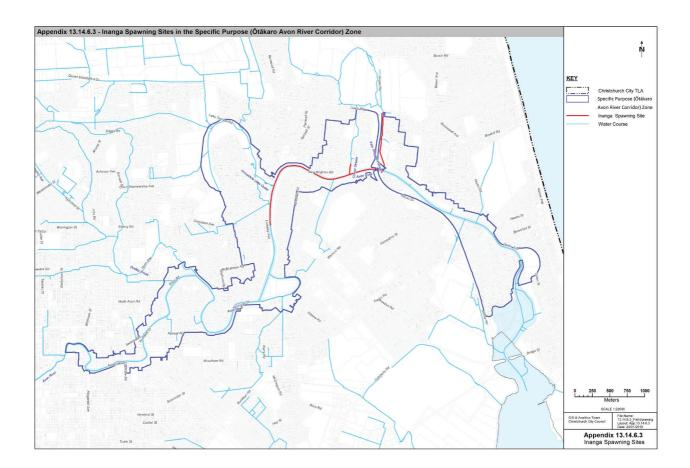
## <u>Ōtākaro Avon River Corridor Indicative Stopbank cross-section</u>



## Appendix 13.14.6.2 Pre-Earthquake Activities List

Legal Description	Address	Map Ref	Pre-Earthquake Zone	<u>Alternative</u>
				<u>Zone</u>
LOT 1 DP 66188	76 Atlantis Street	<u> 26</u>	L1 (Map 27A)	RS
PT LOT 1 DP 12070 AND	122 Avonside Drive	32	L2 (Map 39A)	RSDT
PT LOT 2 DP 26713				
PT LOT 2 DP78	202 Avonside Drive	32	L1 (Map 40A)	RS
LOT 10 DP 27561	92 Bexley Road	<u> 26</u>	L1 (Map 34A)	RS
LOT 245 DP 37943	7 Chale Lane	<u> 26</u>	L1 (Map 34A)	RS
LOT 1 DP 7732	30 Cowlishaw Street	32	L1 (Map 40A)	RS
PT LOT 41 DP 78	42A Cowlishaw Street	<u>32</u>	L1 (Map 40A)	RS
LOT 8 DP 23850	238 Fitzgerald Avenue	32	L2 (Map 39A)	RSDT
FLAT 1 DP 46703 ON	1/256 Fitzgerald	32	L3 (Map 39A)	RMD
<b>LOT 1 DP 46513 HAVING</b>	Avenue			
SHARE IN 2408M <sup>2</sup>				
FLAT 2 DP 46703 ON	2/256 Fitzgerald	<u>32</u>	L3 (Map 39A)	RMD
<b>LOT 1 DP 46513 HAVING</b>	<u>Avenue</u>			
SHARE IN 2408M <sup>2</sup>				
FLAT 3, BALCONY AND	3/256 Fitzgerald	<u>32</u>	L3 (Map 39A)	RMD
STAIRS 3 DP 46703 ON	<u>Avenue</u>			
LOT 1 DP 46513 HAVING				
SHARE IN 2408M <sup>2</sup>				
FLAT 4, BALCONY AND	4/256 Fitzgerald	32	L3 (Map 39A)	RMD
STAIRS 4 DP 46703 ON	<u>Avenue</u>			
LOT 1 DP 46513 HAVING				
SHARE IN 2408M <sup>2</sup>				
LOT 32 DP 54073	123 Hulverstone Drive	<u> 26</u>	L1 (Map 33A)	<u>RS</u>
LOT 48 DP 18848	137 Locksley Avenue	<u>33</u>	L1 (Map 33A)	<u>RS</u>
LOT 12 DP 17824	6 Moyna Avenue	<u>33</u>	L1 (Map 33A)	<u>RS</u>
LOT 2 DP 371520	15 Mundys Road	<u>33</u>	L1 (Map 33A)	<u>RS</u>
LOT 10 DD 16303	485 New Brighton	26	L1 (Map 34A)	<u>RS</u>
LOT 18 DP 16283	Road	<u> 26</u>		
LOT 1 DP 9286	487 New Brighton	<b>26</b>	L1 (Map 34A)	<u>RS</u>
LOT 1 DP 3280	<u>Road</u>	20		
LOTS 1-2 DP 23072	615 Pages Road	<u>33</u>	B4 (Map 34A)	<u>CL</u>
PT LOT 1 DP 785	47 Rawson Street	<u>33</u>	L1 (Map 34A)	<u>RS</u>
LOT 1 DP 365556	57 River Road	32	L2 (Map 40A)	RSDT
FLAT 1, CARPORT 1,	1/213A River Road	32	L1 (Map 40A)	RS
SHED 1 DP 39357 ON				
LOT 1 DP 23515 HAVING				
SHARE IN 923M <sup>2</sup>				
LOT 49 DP 15044	333 River Road	<u>32</u>	L1 (Map 33A)	<u>RS</u>
LOT 26 DP 24416	18 Tasman Place	<u>25</u>	L1 (Map 33A)	<u>RS</u>
LOT 32 DP 81219	9 Velsheda Avenue	33	L1 (Map 34A)	RS
LOT 2 DP 82681	46A Vogel Street	32	L3 (Map 40A)	RMD
LOT 4 DP 6463	50 Wainoni Road	33	L1 (Map 33A)	RS

## **Appendix 13.14.6.3 Inanga Spawning Sites**



# **Planning Maps**

- Amend the 'Central City Maximum Building Height Planning Map' to the extent that the
  current building overlays (14m and 11m) that apply to that part of the Regeneration Area
  within the Central City are removed.
- Amend 'Zones, Other Notations, Designations and Heritage Orders Planning Maps 25A, 26A, 32A, 33A, 34A and Central City Zoning to the extent that Planning Maps 2–7 below require.
- Amend 'Legend Zones, Other Notations, Designations and Heritage Orders' to the extent that Legend 8 below requires.
- Amend 'Natural Hazards and Water Bodies' Planning Maps 25B, 26B, 32B, 33B, 34B and Central City to the extent that the 'Fixed Minimum Floor Level Overlay within Flood Hazard Management Area' overlay is removed from the Regeneration Area and wholly replaced with the 'Flood Management Area' overlay – as per Planning Maps 9–14 below.

Amend any other Maps, Appendices, Tables or Diagrams to the extent required to be consistent with Planning Maps 1–7 and 9–14 below.

#### Note:

To understand the extent of the amendments, it is recommended that Maps 1–7 are compared with the Christchurch District Plan: 'Central City Maximum Building Height Planning Map', 'Central City Zoning, Other Notations, Designations and Heritage Planning' Map and 'Zones, Other Notations, Designations and Heritage Orders' Planning Maps 25A, 26A, 32A, 33A, 34A. Furthermore, it is recommended that Maps 9–14 are compared with the Christchurch District Plan 'Natural Hazards and Water Bodies' Planning Map Central City and 'Natural Hazards and Water Bodies' Planning Maps 25B, 26B, 32B, 33B and 34B. The Christchurch District Plan Planning Maps can be accessed at:

https://districtplan.ccc.govt.nz/pages/plan/book.aspx?exhibit=DistrictPlan.

#### Map/Legend

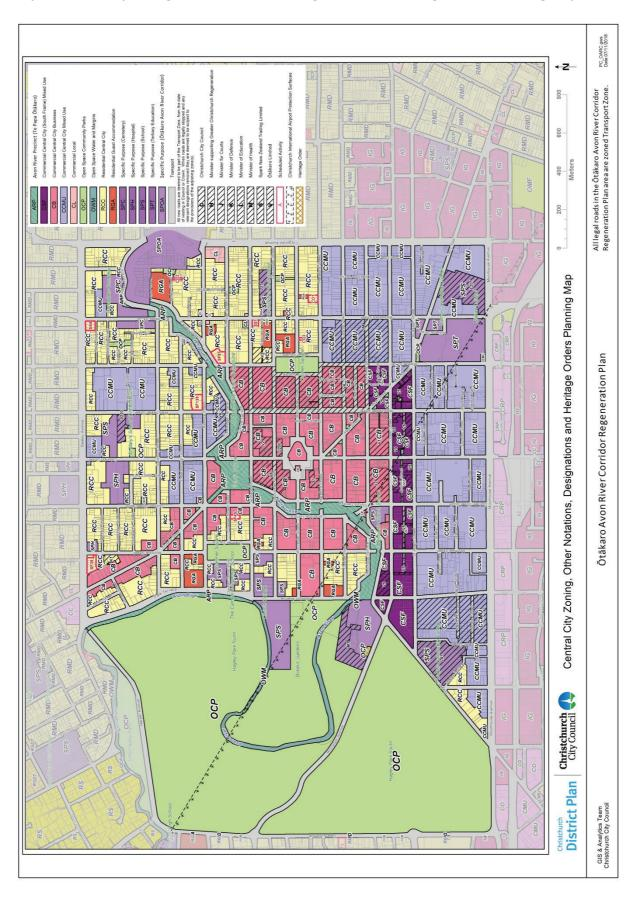
- 1. Central City Maximum Building Height Planning Map
- 2. Central City Zoning, Other Notations, Designations and Heritage Orders Planning Map
- 3. Zones, Other Notations, Designations and Heritage Orders Planning Map 25A
- 4. Zones, Other Notations, Designations and Heritage Orders Planning Map 26A
- 5. Zones, Other Notations, Designations and Heritage Orders Planning Map 32A
- 6. Zones, Other Notations, Designations and Heritage Orders Planning Map 33A
- 7. Zones, Other Notations, Designations and Heritage Orders Planning Map 34A
- 8. Legend Zones, Other Notations, Designations and Heritage Orders
- 9. Natural Hazards and Water Bodies Planning Map 25B
- 10. Natural Hazards and Water Bodies Planning Map 26B

- 11. Natural Hazards and Water Bodies Planning Map 32B
- 12. Natural Hazards and Water Bodies Planning Map 33B
- 13. Natural Hazards and Water Bodies Planning Map 34B
- 14. Natural Hazards and Water Bodies Planning Map Central City
- 15. Legend Natural Hazards and Water Bodies (for information purposes only)

009 400 Meters 200 Central City Maximum Building Height Planning Map Ōtākaro Avon River Corridor Regeneration Plan District Plan Christchurch City Council GIS & Analytics Team Christchurch City Council

Map 1. Central City Maximum Building Height Planning Map

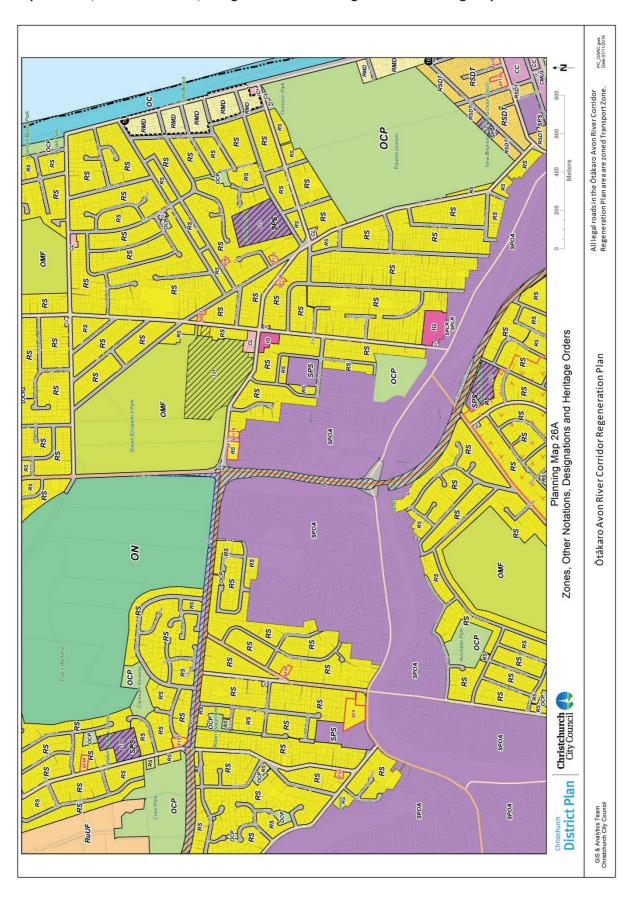
Map 2. Central City Zoning, Other Notations, Designations and Heritage Orders Planning Map



All legal roads in the Ōtākaro Avon River Corridor Regeneration Plan area are zoned Transport Zone. OCP OMF RNN OMF RuUF CRP Planning Map 25A Zones, Other Notations, Designations and Heritage Orders RS Ōtākaro Avon River Corridor Regeneration Plan RuUF OCP RS **District Plan** GIS & Analytics Team Christchurch City Council

Map 3. Zones, Other Notations, Designations and Heritage Orders Planning Map 25A

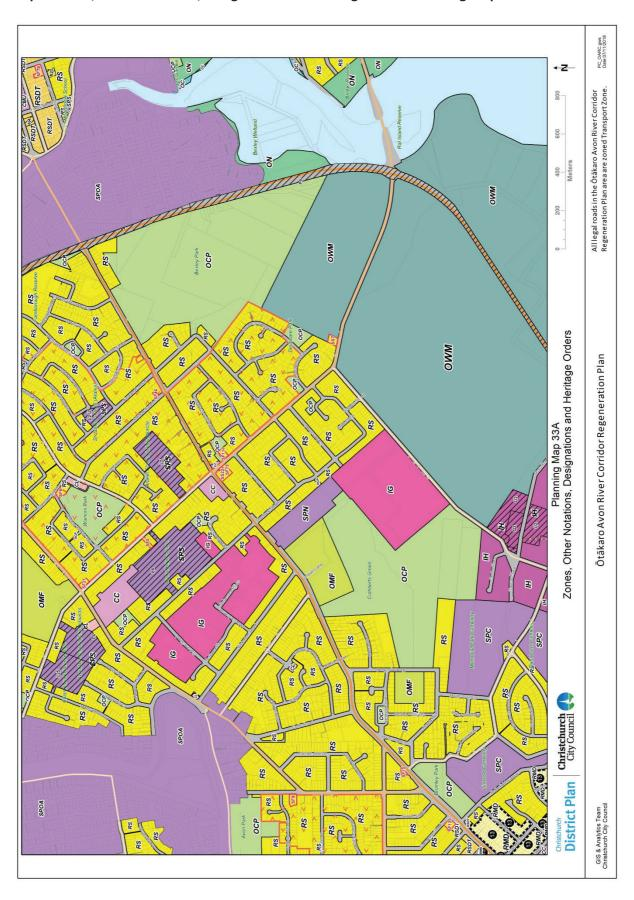
Map 4. Zones, Other Notations, Designations and Heritage Orders Planning Map 26A



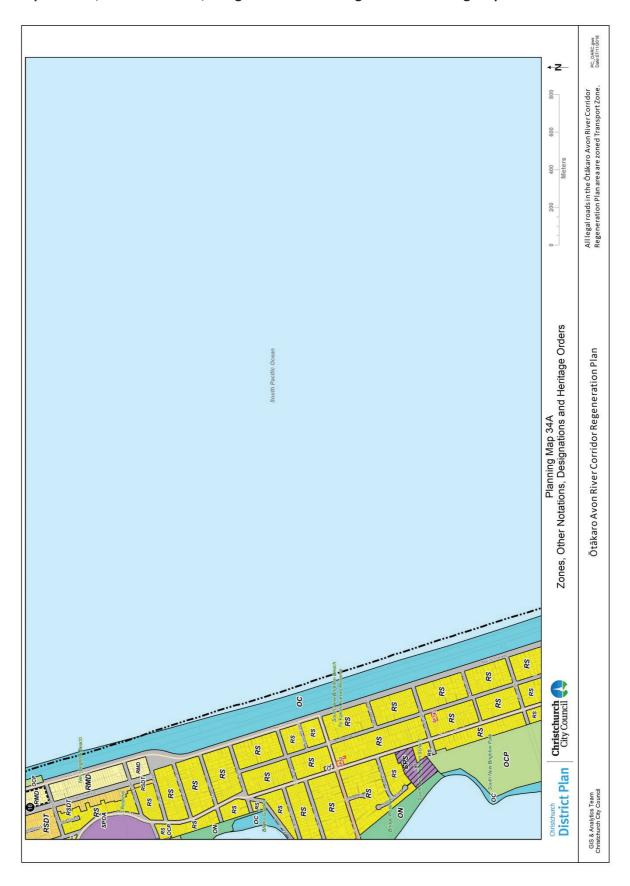
PC\_OARC.g All legal roads in the Ōtākaro Avon River Corridor Regeneration Plan area are zoned Transport Zone. RS RS RS SPOA 200 RSDT RS RS [8] RMD RMD Planning Map 32A Zones, Other Notations, Designations and Heritage Orders RS Ōtākaro Avon River Corridor Regeneration Plan RS RS RMD RS RSDT RMD RMD OCP RMD 귕 Refer to Centrel City Plenning Webs RMD RMD RSDT RSDT RMD [ 8 8 8 8 7 RMD RMD Christchurch City Council RSD SSD SPH RMD **District Plan** GIS & Analytics Team Christchurch City Council RSDT

Map 5. Zones, Other Notations, Designations and Heritage Orders Planning Map 32A

Map 6. Zones, Other Notations, Designations and Heritage Orders Planning Map 33A



Map 7. Zones, Other Notations, Designations and Heritage Orders Planning Map 34A



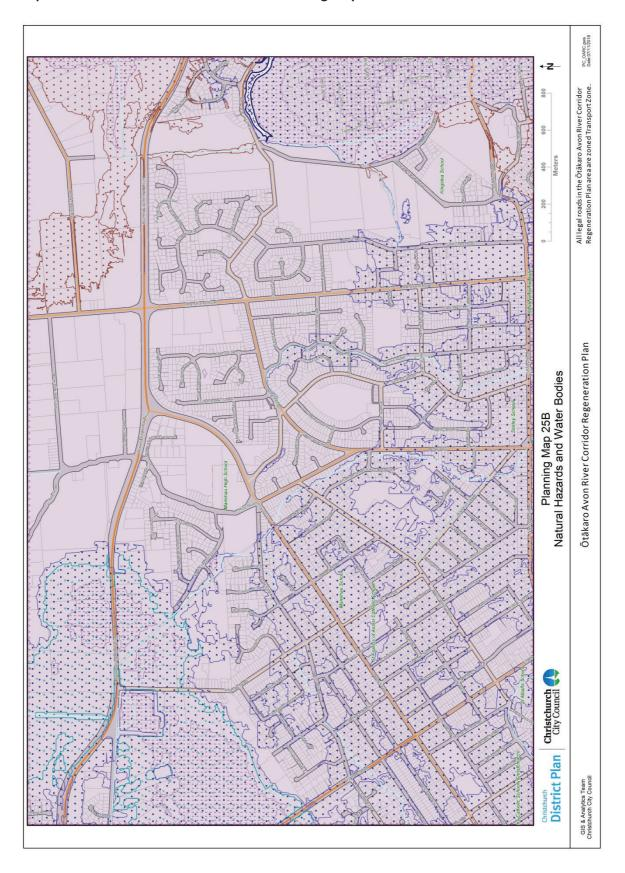
Legend 8. Zones, Other Notations, Designations and Heritage Orders

Zones, Other Notations, Designations and Heritage Orders Ötäkaro Avon River Corridor Regeneration Plan

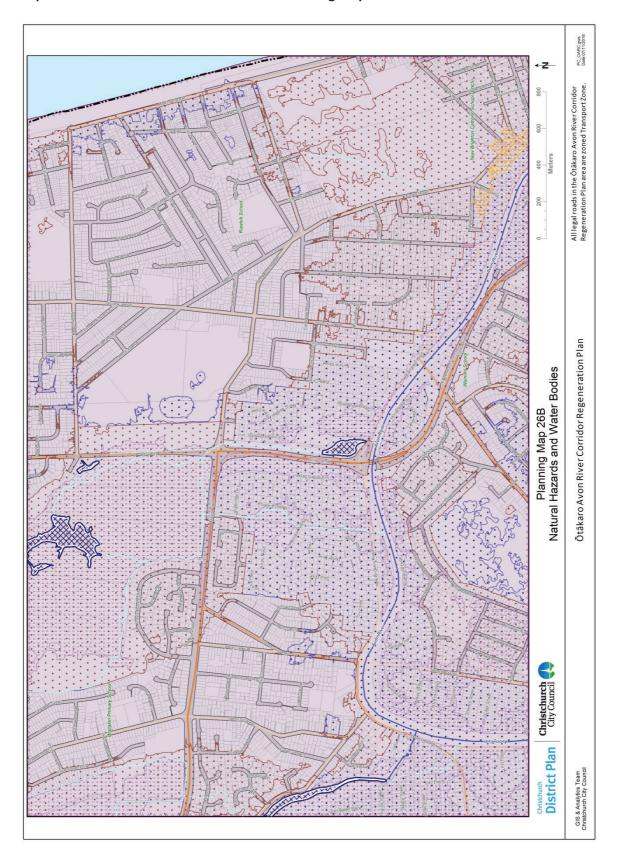




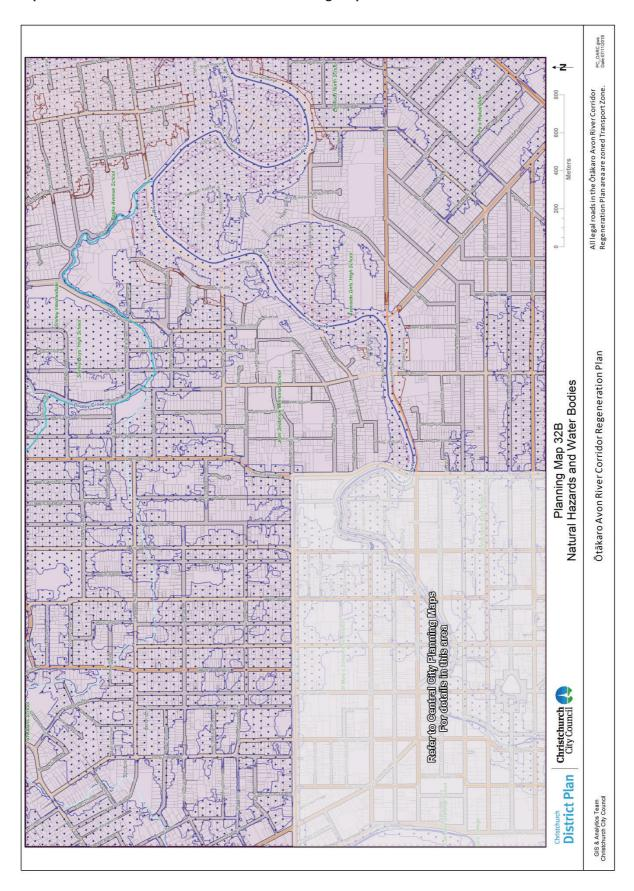
Map 9. Natural Hazards and Water Bodies Planning Map 25B



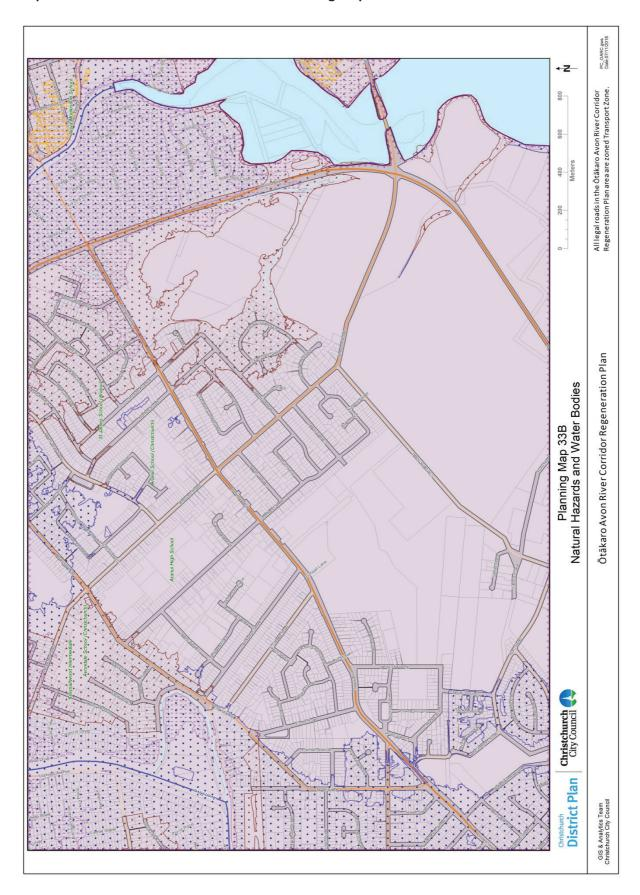
Map 10. Natural Hazards and Water Bodies Planning Map 26B



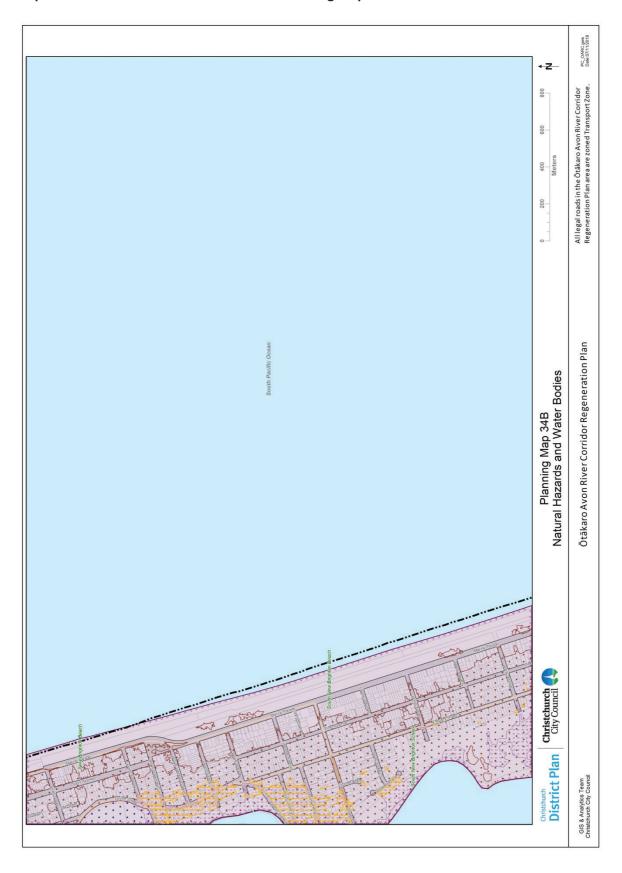
Map 11. Natural Hazards and Water Bodies Planning Map 32B



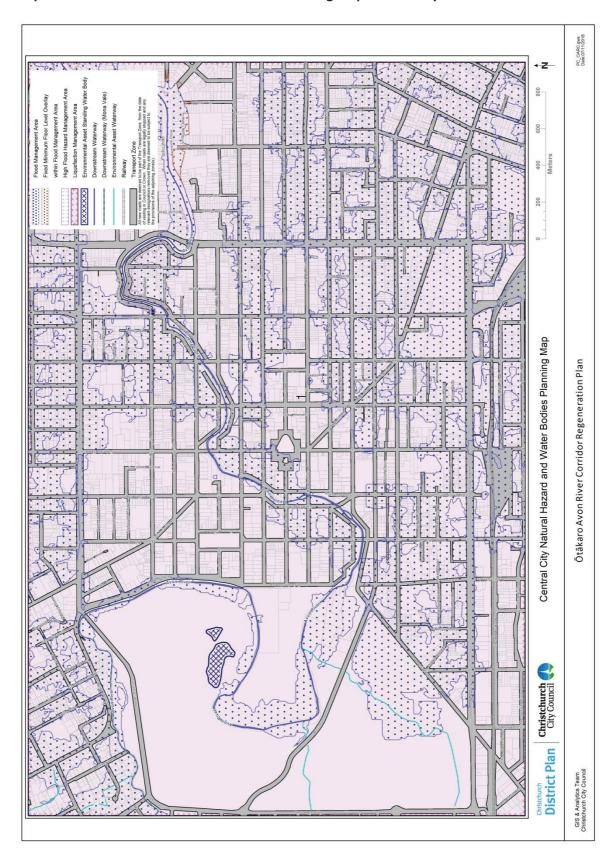
Map 12. Natural Hazards and Water Bodies Planning Map 33B




Map 13. Natural Hazards and Water Bodies Planning Map 34B



Map 14. Natural Hazards and Water Bodies Planning Map Central City



Legend 15. Natural Hazards and Water Bodies (for information purposes only)





Legend Natural Hazards and Water Bodies Published 19 December 2017

# Canterbury Land and Water Regional Plan

## Section 9 Christchurch-West Melton

Insert the following Objective on page 176 under 9.3 Fresh Water Outcomes

**Ōtākaro Avon River Corridor Regeneration** 

Objective 9.3.1 The benefits of a regenerated Ōtākaro Avon River Corridor to Christchurch and its communities are recognised and enabled.

Amend the title and insert the following new policies on page 177 **Earthquake Recovery** <u>and</u> <u>Regeneration</u>

(...)

- 9.4.8a Enable the regeneration of the Ōtākaro Avon River Corridor as shown on Map 9.3, provided the adverse effects on the environment are mitigated.
- 9.4.8b Ensure a focused and expedited decision-making process for the Ōtākaro Avon River
  Corridor by requiring resource consent applications submitted by or on behalf of the
  Christchurch City Council, Canterbury Regional Council or the Crown, to be processed
  and considered without public notification where these are for the construction of:
  - i. Stopbanks and stormwater infrastructure;
  - ii. Landings; and
  - iii. Walking and cycling paths;

as identified in the Ōtākaro Avon River Corridor Regeneration Plan.

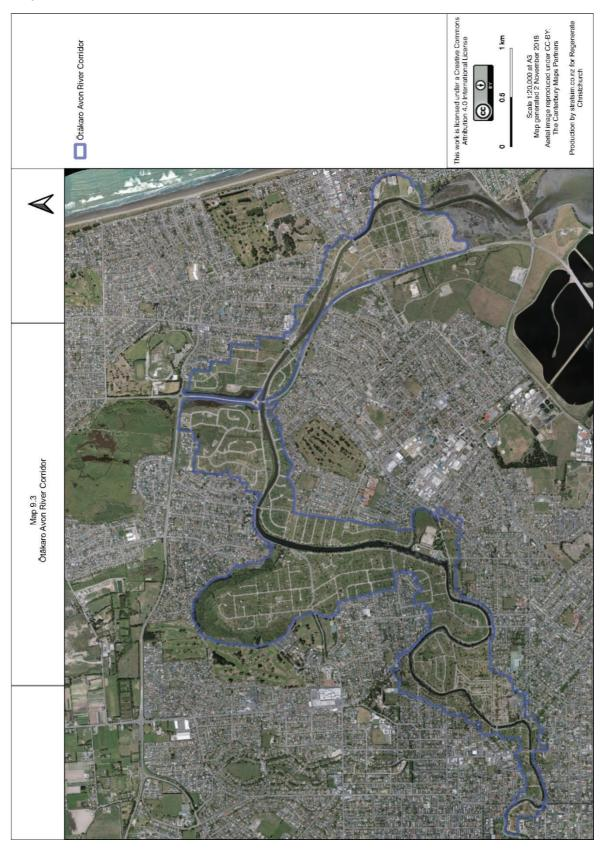
For the avoidance of doubt, construction includes but is not limited to earthworks, vegetation removal, ecological restoration, the creation of paths and roads, works in water bodies, the diversion of water, and the establishment of structures in a Landing Overlay.

Insert the following in Section 9 General Rules on page 187 as follows:

9.5.14A Pursuant to section 95A of the RMA, an application for a controlled, restricted discretionary or discretionary activity resource consent submitted by or on behalf of the Christchurch City Council, Canterbury Regional Council or the Crown within the Ōtākaro Avon River Corridor for the construction of stopbanks and stormwater infrastructure, Landings and walking and cycling paths will be processed and considered without public notification.

Insert a Map 9.3 of the Ōtākaro Avon River Corridor Area on page 196

Map 9.3 Ōtākaro Avon River Corridor



Published in August 2019 by Regenerate Christchurch Christchurch, New Zealand



This work is licensed under the creative Commons Attribution 4.0 International License.

To view a copy of this license, visit https://creativecommons.org/licenses/by/4.0.

ISBN 978-0-473-49291-5 (Print) ISBN 978-0-473-49292-2 (Online)